WORKING PAPER 255

Framework for assessing ecosystem services from bamboo forests

Lessons from Asia and Africa

Kiran Paudyal Shankar Adhikari Sunil Sharma Yusuf B. Samsudin Bijaya Raj Paudyal

Anil Bhandari Emiru Birhane **Girmay Darcha Trinh Thang Long Himlal Baral**







Forests, Trees and

Working Paper 255

Framework for assessing ecosystem services from bamboo forests

Lessons from Asia and Africa

Kiran Paudyal The University of Melbourne (UOM) and Forest Action

Shankar Adhikari Ministry of Forest and Environment of Nepal

Sunil Sharma Prime Eco-Services

Yusuf B Samsudin Center for International Forestry Research (CIFOR)

Bijaya Raj Paudyal Environmental Forestry Consultancy

Emiru Birhane Mekelle University

Girmay Darcha Mekelle Agricultural Research Center

Anil Bhandari University of Natural Resources and Life Sciences (BOKU)

Trinh Thang Long International Bamboo and Rattan Organisation (INBAR)

Himlal Baral Center for International Forestry Research (CIFOR)

Center for International Forestry Research (CIFOR)

Working Paper 255

© 2019 Center for International Forestry Research



Content in this publication is licensed under a Creative Commons Attribution 4.0 International (CC BY 4.0), http://creativecommons.org/licenses/by/4.0/

DOI: 10.17528/cifor/007433

Paudyal K, Adhikari S, Sharma S, Samsudin YB, Paudyal BR, Bhandari A, Birhane E, Darcha G, Trinh TL and Baral H. 2019. *Framework for assessing ecosystem services from bamboo forests: Lessons from Asia and Africa*. Working Paper 255. Bogor, Indonesia: CIFOR.

CIFOR Jl. CIFOR, Situ Gede Bogor Barat 16115 Indonesia

T +62 (251) 8622-622 F +62 (251) 8622-100 E cifor@cgiar.org

cifor.org

We would like to thank all funding partners who supported this research through their contributions to the CGIAR Fund. For a full list of the 'CGIAR Fund' funding partners please see: http://www.cgiar.org/our-funders/

Any views expressed in this publication are those of the authors. They do not necessarily represent the views of CIFOR, the editors, the authors' institutions, the financial sponsors or the reviewers.

Contents

Acknowledgements			
A	bbreviations	vi	
1	Introduction	1	
2	Method	3	
	2.1 Literature review	3	
	2.2 Inductive use of qualitative case studies	4	
3	Ecosystem services from bamboo forests	6	
	3.1 Bamboo forests: Typologies	6	
	3.2 Revisiting the concept: Defining and classifying the ES	6	
	3.3 Major ES provided by bamboo forests	7	
4	Bamboo forests' ES compared with major LULC types	11	
5	Framework for assessing ES from bamboo forests	13	
6	Methods and tools for assessing ES from bamboo forests	15	
7	Case studies – Ecosystem services associated with bamboo forests	17	
	7.1 Case 1: Gaurinagar village, Chitwan District, Nepal	17	
	7.2 Case 2: Mount Batur, Bali, Indonesia	19	
	7.3 Case 3: Sareko Tibia (village) in Northern Ethiopia	20	
	7.4 Synthesis of three cases	22	
8	Final remarks	24	
R	eferences	25	

List of figures and tables

Figures

1.	Procedures adopted for document searches using keywords in various web-based	
	databases.	3
2.	A framework for assessing ecosystem services (ES) from bamboo forests.	14
3.	Location of case study sites in Nepal, Indonesia and Ethiopia.	17
4.	Comparisons of ecosystem services (ES) of various forest types in Gaurinagar assessed	
	qualitatively.	18
5.	Key ecosystem services (ES) of bamboo and planted forests at Mt Batur assessed qualitatively.	20
6.	Savanna bamboo planted as a homestead agroforestry system in Tselemti District.	21
7.	Comparisons of ecosystem services (ES) of various forest types in Sareko village assessed	
	qualitatively.	22

Tables

1.	List of ecosystem services (ES) from bamboo forests including description and indicators	
	of each ES, unit of measurement, beneficiary and the scale of ES.	7
2.	Qualitative comparison of ecosystem services (ES) from bamboo forests relative to natural	
	forests, planted forests, grasslands and agricultural lands.	12
3.	A comparison of tools for assessing ecosystem services (ES) from bamboo forests.	16
4.	Capacity of ecosystem services (ES) supply of bamboo forests.	23

Acknowledgements

This research was conducted by the Center for International Forestry Research (CIFOR) as part of the CGIAR Research Program on Forests, Trees and Agroforestry and supported by the International Bamboo and Rattan Organisation (INBAR), China. Nepal Foresters' Association, Forest Action, Nepal and experts from Nepal, Indonesia and Ethiopia are gratefully acknowledged for their support for the study. We would like to thank Shyam Krishna Poudel and Arun Jyoti Nath for their valuable comments to earlier versions of this paper.

Abbreviations

ARIES	Artificial Intelligence for Ecosystem Services
ES	Ecosystem Services
FAO	Food and Agriculture Organization of the United Nations
InVEST	Integrated Valuation of Ecosystem Services and Trade-offs
MEA	Millennium Ecosystem Assessment
MIME	Multiscale Integrated Models of Ecosystem Services
NGOs	Nongovernmental Organizations
NTFP	Non-Timber Forest Product
TEEB	The Economics of Ecosystems and Biodiversity
TESSA	Toolkit for Ecosystem Service Site-based Assessment

1 Introduction

Bamboo is a fastest growing grass species and is an important forest type in the tropical and subtropical regions of Africa, Asia, and Central and South America (Lobovikov et al. 2007; Buckingham et al. 2014; Troy Mera and Xu 2014). Bamboo is an important non-timber forest product (NTFP) and an integral part of forestry, but it is also widespread outside the forests, including on farmlands, riverbanks, roadsides and urban areas (Lobovikov et al. 2007). Although forest areas have drastically decreased in many countries, bamboo forests have progressively increased globally (Lei 2001; Zhou et al. 2005; Buckingham et al. 2014). Bamboo forests, including both natural and planted ones, cover 31.5 million ha (FAO 2010). These bamboo forests are valuable assets which not only support poverty reduction and economic development but also contribute to environmental conservation (Effah et al. 2014; Phimmachanh et al. 2015). With this, the image of bamboo forests is quickly changing from 'poor people's trees' to high-tech industrial raw materials that can be used to replace the timber and other raw materials taken from natural and planted forests (Lobovikov et al. 2007, 2009). While raw material supply from forests is decreasing, bamboo can meet demands for raw material at a global scale.

Various goods and services provided by bamboo forests that promote human well-being are regarded as ecosystem services (ES); these provide landscape restoration, prevention of soil and sediment loss, food supply, domestic and industrial raw materials, and carbon sequestration (Zhou et al. 2005; Yiping et al. 2010; Sohel et al. 2015). Many studies show that bamboo is also important for restoration of degraded lands that play a key role in achieving recently adopted global restoration targets. Targets include the Bonn Challenge (to restore 150 million ha of degraded and deforested land by 2020), the New York Declaration on Forests (to restore 350 million ha by 2030) (Jacobs et al. 2015; Paudyal et al. 2017b; Reij and Winterbottom 2017), the Great Green Wall Initiative¹, Land Degradation Neutrality² and Sustainable Development Goals (Wood et al. 2018).

Ecosystem services from bamboo forests have been intimately associated with human well-being since time immemorial (Bajracharya et al. 2013). In developing countries, bamboo is an important component of the rural farming system and plays a critical role in the rural economy, helping to sustain the livelihoods of rural people. Bamboo enterprises are the primary source of subsistence livelihoods and a source of economic upliftment for poor and underprivileged people (Lobovikov et al. 2009; Nath et al. 2009; Hogarth and Belcher 2013; Partey et al. 2017). Bamboo also provides numerous environmental services. For example, it protects traditional houses from strong winds, and fulfils the requirements for house construction materials and fuelwood purposes (Nath et al. 2009, 2015; Partey et al., 2017).

Besides contributing to local economies and the environment, global bamboo industries have rapidly developed in recent years and contributed more than USD 60 billion annually (INBAR 2019a), proving that bamboo forests have the potential to contribute to inclusive and green economic development at regional and global levels (Lobovikov et al. 2007; INBAR 2019a). Bamboos are the world's most traded NTFPs, and have become central to emerging economies around the globe, especially in tropical regions (INBAR 2006; Lobovikov et al. 2007). Bamboos are fast growing and a sustainable wood alternative, have a high potential for carbon sequestration and are viable resources for poverty alleviation and climate change adaptation (Lobovikov et al. 2007; Liese, 2009). Furthermore, bamboo is important for the rehabilitation of degraded land, as a timber substitute, for erosion control and watershed protection (INBAR 2006). With its fast growth rate and high annual regrowth after harvesting, bamboo forests have a high carbon stock potential (Yiping et al. 2010), especially when the harvested culms are used as durable products (Nath et al. 2009).

¹ https://www.unccd.int/actions/great-green-wall-initiative

² https://www.unccd.int/actions/achieving-land-degradation-neutrality

The ES assessment of bamboo forests can serve many purposes, including: (i) raising clarity and awareness of the relative importance of bamboo forests to policymakers, investors, environmental NGOs and local communities, (ii) improving the efficient use of limited funds by identifying where bamboo forests can achieve enormous benefits at the lowest cost, (iii) supporting new opportunities to link bamboo forests with ES markets (Gu et al. 2019), (iv) providing guidance for decision-makers in understanding user preferences and the relative value that people place on ES, (v) generating information for designing bamboo forests so as to maximize their contribution to local communities, broader society and the global environment, and (vi) showing the potentiality of bamboo plantation in the restoration of degraded land to achieve the aim of the UN Decade of Restoration (UNEP 2019). In the approach outlined here, the values ascribed to various ES are determined by the beneficiaries of the particular ES, which range from local to global markets.

Although bamboo forests provide a number of ES, statistics on the ES assessment are often poor, inconsistent and based on the different definitions, assumptions and methodology in different countries, indicating that tools and a common methodological approach are missing (Lobovikov et al. 2007); these should be easily applicable, especially in data-poor regions (Paudyal et al. 2015). To our knowledge, there is not any robust framework for assessing the ES, especially from bamboo forests. Therefore, our paper attempts to fill this gap.

In this paper, we reviewed the current assessment approaches and identified ES from bamboo forests and proposed a pragmatic yet straightforward framework for assessing ES from bamboo forests. This paper is organized into eight sections. Section 1 introduces the issues and outlines the scope of the paper. The subsequent section briefly describes the method used for this paper. Section 3 discusses the typologies of bamboo forests, revisits the concepts of ES and highlights the major ES from bamboo forests. Section 4 further compares the ES from bamboo forests with ES from the major land use and land cover types including natural forests, planted forests, grasslands and agricultural lands. Section 5 provides a framework for assessing ES from bamboo forests, and the methods and tools are presented in Section 6. Section 7 presents the case studies from Nepal, Indonesia and Ethiopia demonstrating ES from bamboo forests that give local to global benefits, and the lessons learnt. Finally, Section 8 concludes.

2 Method

2.1 Literature review

An extensive literature search was undertaken from October 2018 to March 2019 using the Scopus database, the single largest abstract and indexing database (Burnham 2006; Falagas et al. 2008; Kulkarni et al. 2009; Bar-Iilan 2018). The review focused on four areas of interest, i.e. ES assessment, ES framework, ES assessment methods/tools, and ES from bamboo forests in general with a particular focus on ES from a bamboo forest in each of the case study countries.

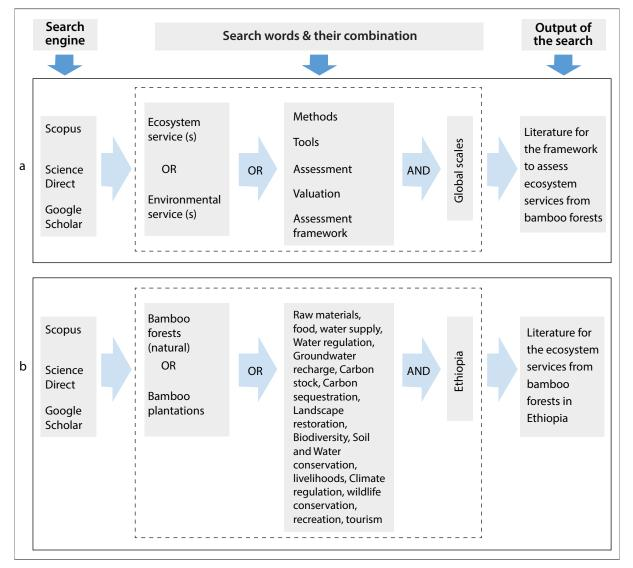


Figure 1. Procedures adopted for document search using keywords in various web-based databases. (a) Process of document search for the framework to assess ecosystem services (ES) from bamboo forests. (b) Process of searching literature-related ES from bamboo forests in Ethiopia. The process in (b) was repeated to identify ES from bamboo forests in Nepal and Indonesia.

Many combinations of keywords (Figure 1) were used to find more articles. The search first identified articles containing the words in different combinations such as (i) 'ecosystem services(s)' OR 'environmental service(s)' AND 'assessment', (ii) 'ecosystem services(s)' OR 'environmental service(s)' AND 'framework', and (iii) 'ecosystem services(s)' OR 'environmental service(s)' AND 'methods and tools' in the title, abstract and keywords to explore appropriate methods and tools and to define a potential framework for the ES assessment from bamboo forests. Further, a literature search was conducted with a combination of words 'ecosystem services(s)' OR 'environmental services', 'AND 'bamboo forests' to find articles directly mentioning ecosystem services from bamboo forests. Other combinations of keywords were used, such as 'bamboo forests (natural) and bamboo plantations' AND 'raw materials.' These were further investigated with other items, such as subsistence livelihoods, industrial raw materials, food, water supply, water regulation, carbon sequestration, climate regulation, wildlife conservation, biodiversity, recreation, tourism and so on. Additional literature written in the English language was searched separately for Nepal, Indonesia and Ethiopia using similar search syntaxes. However, a couple of research studies written in Bhasha Indonesia were utilized for the Indonesian case and interpreted through the Indonesian experts.

To capture additional relevant information, we continued to search using databases for articles including conference proceedings, book chapters, government publications, technical reports, agency reports, student theses and synthesis papers in regard to the ES themes mentioned above and bamboo forests. We conducted a quick review of the abstracts of the retrieved articles to evaluate their relevance to the purpose of the study. Later, we evaluated these articles in detail after preparing a list of articles of interest. The aim of reviewing these articles was to glean the latest developments in ES science (assessment, method/tools and framework) as practiced in forestry and other sectors globally and to utilize this learning to develop a framework in the context of assessing ES from bamboo forests.

The most significant articles and reports related to an ES framework, bamboo forests and various ES from bamboo forests were selected, reviewed and qualitatively analyzed. For this, we utilized the 'applied thematic analysis' (ATA) approach (Guest et al. 2012) to investigate the framework for ES assessment and ES from bamboo forests from Nepal, Indonesia and Ethiopia, as applied to a study in Nepal (Paudyal et al. 2017a) and South Africa (Sitas et al. 2014). The ATA process is designed to identify and scrutinize themes from textual data in a transparent and credible way (Tuckett 2005; Guest et al. 2012). Based on the process, different themes and subthemes according to the types of ES were created through a literature search. Finally, identified ES were categorized using the TEEB (2010) classification system which covers provisioning, regulating, cultural and support services.

2.2 Inductive use of qualitative case studies

The proposed ES assessment framework was tested in three countries as case studies with aims to evaluate and improve the framework. This is, perhaps, the most popular research method that has proved effective when examining and understanding complex issues in the real world (Easton 2010; Harrison et al. 2017). Case studies can provide a great deal of mostly qualitative data (Easton 2010). Hence, the case study approach was selected to examine the state of ES from bamboo forests in three countries with contrasting landscapes, economy and culture, i.e. Ethiopia, Indonesia and Nepal. In these countries, bamboo has been linked with traditional livelihoods, culture and source of the national economy by connecting it with people from the cradle to the grave. Further, these countries are members of the International Bamboo and Rattan Organisation (INBAR) and are part of the Global Assessment of Bamboo and Rattan (INBAR 2015, 2019b; Ling et al. 2016). For this, we used peerreviewed papers, published reports and expert opinion for qualitative assessment and ranking. In each case study, ES supply capacity from the bamboo forest was compared with different types of forest. For example, ES supply capacity of the bamboo forest was compared with the ES supply capacity of natural forest and mixed planted forest in Nepal, with mixed planted forest in Indonesia and with woodland and mixed planted forest in Ethiopia.

The authors involved in this study have substantial experience and prior knowledge of the studied countries. Feedback from other stakeholders and agencies has also been incorporated, using expert opinions sought through small workshops organized at each site for experts including women in forestry, agriculture and natural resource management. First, a list of ES from bamboo forests was presented at the workshop. Then the expert team was requested to select 10 key ES at each study site. Thereafter, the ES supply capacity of each land cover type was discussed and the present status of each ES was estimated. Opinions were scaled between 1 and 10, where 1 indicates a very low level and 10 indicates a very high level of ES supply capacity. Participants assigned a value for each ES from 1 to 10 regarding its present status. Participants were allowed to change their ratings at any time. The numerical ratings given by individuals for each ES were entered into an Excel worksheet, analyzed and presented in a radar diagram.

3 Ecosystem services from bamboo forests

3.1 Bamboo forests: Typologies

There exist a wide range of understandings, definitions, and classifications regarding bamboo forests in the literature due to a large number of bamboo species distributed in various parts of the world. Bamboos are regarded as one of the fastest-growing plants on earth (Buckingham 2014) and belong to the Gramineae family and Bambusoideae subfamily Approximately 1662 species of bamboo comprising approximately 121 genera, of which 232 (14%) have been found worldwide beyond their native ranges (Canavan et al. 2017). They can be classified into different categories and managed for various purposes depending upon the characteristics of each type of bamboo forest. Based on the flowering cycle, the bamboos are categorized into three major groups: a) annual flowering bamboos (*Indocalamus wightianus, Ochlandra* spp.); b) sporadic or irregular flowering bamboos (*Bambusa bambos, Bambusa tulda, Dendrocalamus strictus, Thamnocalamus spathiflora*) (Yeasmin et al. 2015). Fundamentally, bamboos are classified according to three different rooting structures: (a) monopodial (diffuse or 'tree-like'); (b) sympodial (clumping), and (c) amphodial (mixed) (Jiang 2007; Buckingham et al. 2014).

Consistent with the characteristics of many other kinds of grass, bamboos grow until they flower, produce seeds and then die. These flowering bamboos are either gregarious (periodic), sporadic (irregular), or both (Shananker et al. 2004; Buckingham et al. 2014). In terms of distribution, bamboos are primarily distributed within tropical and subtropical areas, while there are limited numbers of commercially valuable species from temperate zones, and they are absent from the native flora of Europe (Buckingham et al. 2014).

Furthermore, bamboo forest can also be classified following the classification of planted forest proposed by various scientists (Baral et al. 2016; D'Amato et al. 2017) based on (a) purpose, such as integrated agroforestry at the household level or industrial use; (b) species composition, such as monoculture or mixed species; (c) management objectives such as production or protective functions; (d) intensity of management, such as intensive or low-input management; (e) ownership, such as communal, company, private or public; and (f) scope and scale of operation, such as large and contiguous, or small and fragmented. Although bamboo is classified as a grass, it is woody and tree-like (Jiang 2007; Buckingham et al. 2014), and its characteristics complement tree qualities such as broad distribution, short rotations, low capital and high labor intensity, attractive economic returns, persistent belowground carbon stores, high efficiency of conversion to commercial products, and relatively small investment (Lobovikov et al. 2009).

Bamboo forests can also be broadly categorized into natural bamboo forests and planted bamboo forests. Consequently, the potential for providing various goods and services of both types would differ, depending on the management objectives. For example, bamboo forests managed for edible shoots provide less amount of raw materials and are also likely to supply lower regulating and cultural services. As a result, benefits from these ES (provisioning, regulating and cultural) and their beneficiaries can also differ.

3.2 Revisiting the concept: Defining and classifying the ES

The ES have been defined, interpreted and classified in various ways. In assessing the ES from bamboo forests, we follow the definition and classification proposed by The Economics of

Ecosystems and Biodiversity (TEEB), which defines ES as the direct and indirect contributions of ecosystems to human well-being (TEEB 2010). This definition is also based on the definition of the ES by Millennium Ecosystem Assessment (MEA), but we have used a slight modification, especially as regards the classification of ES. For example, supporting services in MEA is replaced by habitat services, primarily to avoid any double-counting in the ES audit (Baral et al. 2016).

3.3 Major ES provided by bamboo forests

Bamboo forests provide various ES (Shinohara et al. 2014) that generate sociocultural, economic and ecological values and services to local and global stakeholders. They are socioculturally connected with forest and people (e.g. having spiritual significance for local communities), produce raw materials for economic activities with local and industrial applications (e.g. timber, housing, biofuel and crafts) and provide ecological benefits to communities both in and beyond local areas (e.g. carbon stock/sequestration).

The full suite of multiple ES provided by the bamboo forests must be recognized, quantified and valued to give a comprehensive understanding of ES from bamboo forests as all of these values illustrate direct and indirect benefits of bamboo forest ecosystems to human well-being (Table 1).

ES	Description of ES	Indicators of ES (Unit of measurement)	Beneficiary/ use	Scale of ES	References
Provisioning s	ervices				
Food provision	More than 200 species of bamboos provide food (edible and palatable shoots) from wild and cultivated areas throughout the world	 No. of species producing edible shoots Amount of shoot production (tonnes ha⁻¹ yr⁻¹) 	Public/Private	O-R	(Lobovikov et al. 2007; Satya et al. 2010; Chongtham et al. 2011; Choudhury et al. 2012; Troya Mera and Xu 2014; Basumatary et al. 2015; Xu et al. 2018)
Forage production	Bamboo supplies forage that is popular for local livestock development everywhere	 Amount of raw material supply (HL ha⁻¹ yr⁻¹ or tonnes ha⁻¹yr⁻¹) 	Private	O-R	(Partey et al. 2017)
Timber (construction materials)	Many bamboo species provide construction timber and are used for building raw materials, modern engineered bamboo products, composite panels and boards. Engineered bamboo may well replace steel, wood and concrete in may uses	 No. timber-producing bamboo species Amount of timber bamboo production (No. of clumps/stands per ha or tonnes ha⁻¹yr⁻¹) 	Private	O-G	(Lobovikov et al. 2007; Chaowana 2013; Bock 2014; Zea Escamilla and Habert 2014; Yeasmin et al. 2015; Nath et al. 2018; van der Lugt et al. 2018; Ahammad et al. 2019)
Raw materials supply	Bamboo provides raw materials for various types of enterprises from traditional domestic to industrial uses such as different types of bamboo housing, flooring, crafts and fiber for pulp, paper and clothes	 No. bamboo clumps/ stands supplying raw materials Amount of raw material supply (tonnes ha⁻¹yr⁻¹) Amount of revenue earned (USD ha⁻¹yr⁻¹) 	Public/Private	O-G	(Lobovikov et al. 2007; Gupta and Kumar 2008; Liese et al. 2015; Yeasmin et al. 2015; Sharma et al. 2016; Dai et al. 2017)

Table 1. List of ecosystem services (ES	S) from bamboo forests including description and indicators of each
ES, unit of measurement, beneficiary	and the scale of ES.

Continued to next page

ES	Description of ES	Indicators of ES (Unit of measurement)	Beneficiary/ use	Scale of ES	References
Bioenergy	Bamboo has traditionally been used as a source of domestic energy and substitute for wood charcoal and mineral coal. Biogas and oil can also be produced from bamboo. Bioenergy can replace fossil fuel and decrease the carbon footprints	 Amount of charcoal (tonnes ha⁻¹yr⁻¹) Amount of oil production (ML ha⁻¹yr⁻¹) Amount of biogas production (e.g. pallets: tonnes ha⁻¹yr⁻¹ or electricity generated from bamboo gasification plants: KWh ha⁻¹yr⁻¹) 	Private	O-R	(Chin et al. 2017; Ladapo et al. 2017; Sharma et al. 2018; Yusuf et al. 2018)
Medicinal resources	Traditional and indigenous medicine derived from bamboo products	 No. of species of medical value Harvestable amount (tonnes ha⁻¹yr⁻¹) 	Public/Private	O-G	(Lobovikov et al. 2007; Panee 2015 Yeasmin et al. 2015)
Freshwater provision	Bamboo forests contribute significantly to water source protection and helps in supplying freshwater	 Presence of water bodies such as no. of springs, ponds and streams Amount of water yield from a particular area (ML ha⁻¹yr⁻¹) No. of projects using water (e.g. watermills, drinking water, irrigation, hydropower plants) 	Public/Private	O-L	(Sun et al. 2006; Liu et al. 2018)
Regulating ser	vices				
Landscape restoration	Restoration of degraded land through planting bamboo	• Total restored area (ha)	Private/Public	O-R	(Rebelo and Buckingham 2015)
Sediment retention	Bamboo forests stabilize the slope and prevent soil erosion, which improves the condition of land and controls floods and landslides. These phenomena reduce the deposition load downstream	 Rate of downstream siltation (tonnes ha⁻¹yr⁻¹) 	Public	O-R	(Embaye 2000; Zhou et al. 2005; Tardio et al. 2017, 2018; van der Lugt et al. 2018)
Carbon sequestration	Bamboo grows faster and can sequestrate carbon from the atmosphere at a faster rate than many tree species	 Amount of carbon sequestration annually (tonnes C ha⁻¹yr⁻¹ or Mg ha⁻¹yr⁻¹) No. of bamboo clumps/stands per ha 	Public	0-G	(Liese 2009; Lobovikov et al. 2009; Song et al. 2011)
Carbon stock	Increased bamboo biomass indicates a higher amount of carbon storage	 Area of bamboo forest (No./ha) No. of clumps/stands per ha Amount of carbon stored (tonnes C ha⁻¹) 	Public	0-G	(Chen et al. 2009; Li et al. 2015; Teng et al. 2016)

Table 1. Continue

ES	Description of ES	Indicators of ES (Unit of measurement)	Beneficiary/ use	Scale of ES	References
Air quality and local climate regulation	Bamboo forests filter the air and remove odors, pollutant gases (nitrogen oxides, ammonia, sulfur dioxide and ozone) and dust particles out of the air through the action of leaves and bark. Improved air quality makes the local climate better	 Total leaf area (TLA) (TLA ha⁻¹) Amount of pollutants absorbed by the bamboo forest (No. of pollutants) 	Public	O-R	(Troy Mera and Xu 2014)
Floods/ landslides control	Bamboo forests control floods and landslides by holding soil particles together through a complex network of roots and rhizomes in the field	 No. of events of landslides/flooding Amount of soil loss (tonnes ha⁻¹yr⁻¹ 	Public	O-R	(Zhou et al. 2005; Lin et al. 2017; van der Lugt et al. 2018)
Groundwater recharge	The increased area of bamboo forests reduces the runoff rate and assists water percolation	Water volume availability downstream (ML ha ⁻¹ yr ⁻¹)	Public	O-N	(Yeasmin et al. 2015)
Water purification	Bamboo forests induce landscapes to filter out and decompose organic waste introduced into land and water and can assimilate and detoxify compounds through soil and subsoil processes	• Amount of quality/ pure water throughout the year (ML ha ⁻¹ yr ⁻¹)	Private/Public	O-N	(Das and Saha 2013)
Moderation of extreme events	Bamboo forests act as a natural buffer, helping to protect against wildlife attacks, strong winds, storms, landslides and other disasters and hence reducing damaging impacts	 Number of extreme events protected against (No. yr⁻¹) 	Public	O-L	(FAO and INBAR 2018)
Habitat service	S				
Habitat provision	Bamboo forests provide suitable habitat for different species (flora & fauna)	• No. of endangered species in the forest	Public	O-N	(Coggins 2000; Linderman et al. 2005; Yeasmin et al. 2015)
Maintenance of biological diversity	Bamboo forests maintain and/or enhance biodiversity by promoting different varieties of bamboo species and providing habitat for wild animals	• No. of species, ecosystems and genetic diversity	Public	0-G	(Sharma and Nirmala 2015; Yeasmin et al. 2015)
Cultural servic	es				
Landscape beauty	Bamboo forests create landscape beautification by preventing land degradation and enhancing landscape restoration and greenery	 Area of landscape covered by bamboo forest (area in ha) No. of visitors appreciating the views of the landscape covered by bamboo forest 	Public	O-R	(Gang 2018; van der Lugt et al. 2018)

Continued to next page

ES	Description of ES	Indicators of ES (Unit of measurement)	Beneficiary/ use	Scale of ES	References
Recreation and ecotourism	Bamboo forests provide opportunities for ecotourism and recreational activities through the promotion of greenery and landscape beautification	 No. of recreation sites No. of visitors per year 	Public/Private	O-R	(Troy Mera and Xu 2014)
Cultural/ religious values	Bamboo materials have been used from the cradle to the grave in many countries because of religious and cultural values associated with bamboo	• No. of cultural and religious events associated with bamboo	Public	O-L	(van der Lugt et al. 2018)

Table 1. Continue

Note: Ecosystem services are further classified into provisioning, regulating, cultural, and habitat services based on The Economics of Ecosystem and Biodiversity (TEEB 2010) ES categories. The scale of ES includes 'O' on-site (in situ delivery), 'L' local (offsite, 100 m to 10 km), 'R' regional (10–1000 km), 'G' global (>1000 km). Key to scale of users: 'O' – on-site users (who live within bamboo and adjoining forests and have protected and managed ES), 'L' – local users (off-site but living within the forest surroundings up to 10 km distance from the bamboo forests and who have also protected and managed bamboo for ES; 'R' – regional users (who live between 10 km and 1000 km downstream of the bamboo forests and in nearby cities, but have not contributed to resource management; 'N' – national users within a country (people living in the country of the study's landscape (Nepal) who also have not contributed to resource management, and do not know where the landscape is located). Key to measurement <u>units:</u> 'no.' – number; 'ML' – megaliters; 'HL' – head load (30 kg); 'tonnes' – metric tonnes (1000 kg); 'ha' – hectare; 'ha⁻¹' – per hectare; 'yr–1' – per year.

4 Bamboo forests' ES compared with major LULC types

Studies on the assessment of ES from both natural forests and planted forests (Gamfeldt et al. 2013; Hayha et al. 2015; Miura et al. 2015; Baral et al. 2016) and agricultural land (Kroeger and Casey 2007; Power 2010; Zhang et al. 2007) are well documented in the literature. However, we found no similar studies on assessing the ES of bamboo forests as such. Bamboo forests can be either stand-alone or part of both natural and planted forests, or even be on agricultural land, making the assessment of ES from these forests more complicated. The literature review indicated that bamboo forests provide the same number of ES compared to land use categories such as forests, grasslands and agricultural land.

Table 2 shows the significance of ES provided by bamboo forests by comparing the ES supply capacity of bamboo forests vis-a-vis other forest types such as natural forests, degraded natural forests, planted forests, grasslands and agricultural lands based on qualitative comparisons from the literature. The actual measurement and quantification of ES in different land use categories is required for a quantitative comparison, which takes a long time and enormous resources and is beyond the scope of this paper. Still, we believe that taking stock of major ES from bamboo forests and comparing them with other land use categories provides insight into the comparative advantage of a bamboo forest and will help in planning and managing interventions as regards bamboo forests in the future. The bamboo forest, for example, is more effective in slope stabilization, and soil erosion control compared with other land-use practices and works as a buffer against extreme events such as floods, storms and landslides (Table 2).

At a particular point of time, both natural and planted forests supply a higher amount of raw/ construction materials as a provisioning service than do bamboo forests. In contrast, bamboo forests supply comparatively more biomass because bamboo has a shorter rotation (3–6 years) and a higher tree density (sometimes more than 10,000 culms per ha) than other tree species. Thus, that they can provide many times the biomass and raw materials of tree species grown either in natural or planted forests, even within a single rotation period. One study shows that a plantation of giant bamboo (*Dendrocalamus giganteus*) with 200 bamboo clumps per hectare can give an annual yield of about 2000 poles with a biomass of as much as 50 tonnes (Ramanayake 2017). Similarly, it seems to have a higher production capacity of certain provisioning services such as food provision, forage production, timber and other construction materials, bioenergy and medicinal resources than that of natural forests.

When it comes to regulating services such as landscape restoration through the processes of sediment retention, floods and landslide control, moderation of extreme events, carbon sequestration and carbon stock of the bamboo forests were found to be higher than those of natural and planted forests (Yiping et al. 2010; Yen and Lee 2011; Thokchom and Yadava 2015; Yuen et al. 2017; FAO and INBAR 2018). Similarly, bamboo forests have a higher capacity for groundwater recharge and a better local capacity to purify water than do natural forests. This is because a dense canopy with mixed and diverse vegetation types, particularly of natural forest, consume a higher amount of water than do forests with intermediate canopy cover (Ilstedt et al. 2016). However, the rate of ES supply depends on the type of bamboo forests (Yiping et al. 2010). It is interesting to note that, except for natural forests, almost all of these regulating services were found to be higher in bamboo forests than in degraded forests, planted forests, grasslands and agricultural lands. As regards habitat provision, bamboo forests showed a higher capacity than planted forests and agricultural land, but lower capacity when compared with natural forests. Similarly, regarding cultural services, especially landscape beauty and ecotourism, bamboo forests had higher ES than degraded natural forests, grasslands and agricultural lands.

There is a trade-off between ES from bamboo forests that depend on management objectives. For example, if a bamboo forest is managed for the shoots (food provision), they are harvested within 1-2 months, which can trigger a negative impact on the production of timber and other raw materials. This phenomenon can also cause a negative impact on many other regulating services such as carbon stocks, carbon sequestration, and sediment retention.

Table 2. Qualitative comparison of ecosystem services (ES) from bamboo forests relative to natural forests, planted forests, grasslands and agricultural lands.

Ecosystem services	Capacity of ES provision supplied by natural bamboo forests in comparison with					
	Natural	Degraded forests	Planted	Grasslands	Agricultural	
	forests		forests		lands	
Provisioning services						
Food provision	L	Н	Н	Н	L	
Forage production	L	L	Н	L	Н	
Timber (construction materials)	L	Н	L	Н	Н	
Raw materials (except timber)	L	Н	Н	Н	Н	
Bioenergy (biomass)	Н	Н	L	Н	Н	
Freshwater provision	Н	Н	?	L	L	
Regulating services						
Landscape restoration	Н	Н	Н	Н	Н	
Sediment retention	Н	Н	Н	Н	Н	
Carbon sequestration	Н	Н	Н	Н	Н	
Carbon stocks	L	Н	Н	Н	Н	
Air quality and local climate regulation	L	Н	?	Н	Н	
Flood/landslide control	Н	Н	Н	Н	Н	
Groundwater recharge	Н	L	?	Н	Н	
Water purification	L	Н	Н	Н	Н	
Moderation of extreme events	Н	Н	Н	Н	Н	
Habitat services						
Habitat provision	L	Н	Н	?	Н	
Maintenance of biological diversity	L	?	Н	?	Н	
Cultural services						
Landscape beauty and recreation	L	Н	L	Н	Н	
Recreation and ecotourism	L	Н	Н	Н	Н	
Cultural/religious values	Н	Н	Н	Н	Н	

Note: Actual provision of ES is determined by several factors including bamboo species, bamboo forest types (natural vs planted, pure vs mixed, and monopodial vs sympodial), management objectives, geographic distribution, site conditions, and management intervention. Thus, the examples given here are only indicative of identifying and comparing the ES from natural bamboo forests (mainly monopodial) in relation to other land cover categories. The tentative comparison is carried out whether the ES from the bamboo forest is higher (H), similar (S), lower (L) and difficult to define (?) than ES from other land uses. Adapted from several studies (de Groot and van der Meer 2010; Baral et al. 2013, 2014; Brockerhoff et al. 2013; Ferraz et al. 2013).

5 Framework for assessing ES from bamboo forests

A comprehensive framework is a valuable and rational tool to apply to identifying important processes (Fisher et al. 2014). Studies of the ES from bamboo forests have tended to be general, and hence, context-specific analysis is essential. However, incorporating more contextual information will often mean dealing with higher levels of complexity (Fisher et al. 2014). Thus, any framework should attempt to understand the parts of complex wholes, methodically dividing the complexity, rather than artificially simplifying it (Ostrom 2009).

As bamboo forests provide many ES beyond food and raw materials production, an improved evidence base is required for effective planning and management of ES from bamboo forests (Yiping et al. 2010; Yuen et al. 2017). Studies show that bamboo forests supply high-level ES values and are more appropriate for soil erosion control and other impacts than are natural forests (Song et al. 2011). In this context, precise ES assessment at different spatial and temporal scales is required for further investment in bamboo forests. However, there has been little focus on the assessment of ES from bamboo forests due to a lack of suitable local frameworks, methods and evaluation tools (Baral et al. 2014, 2016; Paudyal et al. 2015, 2019). To resolve the issue, a common framework for ES assessment from bamboo forests is extremely important. Such a framework can be based on various frameworks used to assess ES from other forests, e.g. planted forests (Baral et al. 2016), community forests (Paudyal et al. 2015), forest management units (Wangchuk et al. 2019) and mountain forests (Baral et al. 2017), and can be modified to fit with bamboo forests.

Figure 2 shows a proposed diagrammatic representation of the framework for the assessment of ES from bamboo forests. The framework follows an expanded explanation with examples from diverse geographies that are chosen solely for their illustrative capacity. Conceptually, the framework consists of three components: (i) bamboo ecology (silviculture and management) (Figure 2a); (ii) ES provision classified using TEEB categories (Figure 2b); and (iii) approaches to assessing ES from bamboo forests (Figure 2c). This section details each component.

The bamboo forest ecosystem forms the foundation of the framework, comprising the set of biophysical processes and structures producing ES that are altered by the silviculture and management of bamboo forests. It includes the scope of the assessment as well as identifies the objectives and process of the assessment including key questions such as underlying objectives, relevant actors, potential ES flows, adequate budget, data availability, suitable approaches and clarification of potential roles and responsibilities of different stakeholders (Rosenthal et al. 2014).

The key ES provided by bamboo forests are marked off using one of the ES classification systems and prioritized based on stakeholders' choice, management objectives and types of bamboo forests. Many studies have recognized that ecosystem benefits derived from bamboo forests could be distinguished based on the different services provided; i.e. (i) provisioning services which include tangible benefits such as raw materials, pulp, food and biomass-based energy; (ii) regulating services, which would bring benefits in the form of increased water infiltration, reduced erosion and climate regulation; (iii) habitat services that bring benefits to wildlife habitat and genetic diversity; and (iv) cultural services including recreation, ecotourism, education and spiritual experiences.

The connection between ecology and management of bamboo, ecosystem benefits and approaches and tools for assessing ES from bamboo forests need to be illustrated because ES are strongly influenced by the silviculture and management methods. Further, beneficiaries of ES are determined because ES

values depend on beneficiaries who vary across local and wider scales (Paudyal et al. 2018b) while enabling both qualitative and quantitative assessments of ES sources and sinks. Further, the framework allows users to design a special approach, process and methods to suit the particular needs of local people, landscape and the predetermined objectives of the bamboo forests depending on available time, data and resources. Finally, the framework suggests that ES provision is analyzed, synthesized and communicated to relevant stakeholders in an appropriate manner that is crucial in the application of the framework in any ES assessment from bamboo forests.

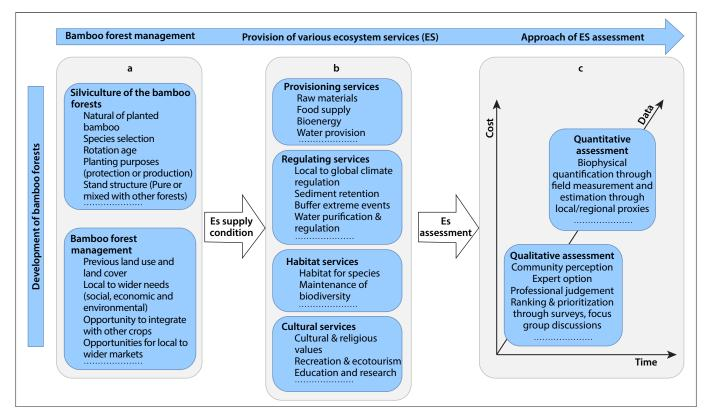


Figure 2. A framework for assessing ecosystem services (ES) from bamboo forests. The framework consists of three main components: (a) silviculture and management of bamboo forests that influence the quality of bamboo forests and supply of ES; (b) potential supply of ES based on TEEB (2010) classification system; and (c) the main approach of assessing ES from bamboo forests, which is associated with cost, time and data. The selection of approach/method and the quality assessment of ES depend on the available cost, time and data requirements for the assessment.

6 Methods and tools for assessing ES from bamboo forests

Several tools have been developed to suit various purposes and scales of assessment. These tools differ in terms of data requirements, technical knowledge and software requirement, assessment types, and whether the outputs are spatially explicit or not. For example, Baral et al. (2017) provide a non-exhaustive list of tools for assessing ES from a mountain ecosystem and categorized them into three groups: (1) stakeholder analysis, (2) market analysis, and (3) modeling analysis. These tools are equally relevant to and useful for assessing ES from bamboo forests. The stakeholder analysis includes focus group discussion, expert consultation and participatory mapping and can provide firsthand qualitative and quantitative information on the specific ES from bamboo forests (e.g. Paudyal et al. 2015; Bhatta et al. 2016; Baral et al. 2017). As the ES can vary in time and space, the stakeholder analysis is critical to identifying the ES available to the different levels of users. These users can be local, regional or global. They can specify ES benefits, such as the cultural, aesthetic, recreational, tourism, educational and cultural/religious values to these users. The stakeholders can also provide qualitative and quantitative data (at least in comparative terms) that can be used in modeling tools to determine the change in the availability of ES from bamboo forests. To enhance local knowledge of the ecosystem over time and space, the participatory mapping technique can generate spatial maps of ES from bamboo forests. However, it is crucial to triangulate information from other sources to enhance the confidence in the data quality and to reduce uncertainty.

Assessment tools Toolkit for Ecosystem Service	Assessment type Quantitative/	Analysis types Framework	Scale Site-level	Software requirement No	Specialized knowledge required	Spatial mapping capacity No
Site-based Assessment (TESSA)	Qualitative	and method				
Integrated Valuation of Ecosystem Services and Trade-offs Tool (InVEST Tool)	Quantitative	Modeling	Watershed/ Landscape/ Regional	Yes (InVEST Tool)	High	Yes
Artificial Intelligence for Ecosystem Services (ARIES)	Quantitative	Modeling	Watershed/ Landscape/ Regional	Yes (Web- based or standalone)	Low-High	Yes
Multiscale Integrated Model of Ecosystem Services (MIMES)	Quantitative	Modeling	Landscape	Yes (SMILE software)	High	Yes
Co\$ting Nature	Quantitative	Modeling	Landscape	Yes (Web- based)	High	Yes
Spatial analysis tool in ArcGIS software	Quantitative/ Qualitative	Modeling	Watershed/ Landscape/ Regional	Yes (ArcGIS software)	High	Yes

Table 3. A comparison of tools for assessing ecosystem services (ES) from bamboo forests.

Note: The user should make an informed choice of the tool for assessing ES from bamboo forests based on the scope of the assessment, scale and resources availability (software and expertise).

Source: Adapted from https://www.birdlife.org/worldwide/science/Toolkit_for_Ecosystem_Service_Site-Based_Assessment/How_TESSA_is_different_from_other_tools

The economic valuation of the ES has become a widely used approach to demonstrate the monetary values of our environment through accounting for all goods and services provided to human beings (MEA 2005; TEEB 2010; Costanza et al. 2014). This approach is considered crucial for raising awareness on the significance of the ES from the environment, and for environmental policy formulation and decision-making (Costanza et al. 2014) and also assists in assessing the trade-offs of ES under different land-use scenarios (Sharma et al. 2018). The economic valuation of ES from bamboo forests can apply the three methods used by Baral et al. (2017) to assess a mountain ecosystem. These methods include: 1) stated-preference technique, 2) revealed-preference technique, and 3) benefit transfer. However, the economic valuation of ES is challenging due to the risk of double accounting, interaction and interdependence of the ES, and the difficulties around monetizing the sociocultural and habitat values. The user should choose the best method based on the availability and reliability of the available data on disaggregated ES.

In addition, several tools for assessing ES have been developed, which can be used to evaluate ES from bamboo forests. Baral et al. (2017) listed some of the popular tools for ES assessment as: (1) Toolkit for Ecosystem Service Site-based Assessment (TESSA), (2) Integrated Valuation of Ecosystem Services and Trade-offs (InVEST) Tool, (3) Artificial Intelligence for Ecosystem Services (ARIES), and (4) Multi-scale Integrated Models of Ecosystem Services. Table 3 compares these tools and two additional tools, i.e. Co\$ting Nature and Spatial Analysis Tool in ArcGIS software for their characteristics such as assessment types, analysis types, scale, software and specialized knowledge requirement and spatial mapping capacity.

7 Case studies – Ecosystem services associated with bamboo forests

This section presents the case studies from Asia and Africa demonstrating that bamboo forests offer important ES in comparison with other forest ecosystems, and that they are crucially important (Figure 3). Among 10 locally relevant ES selected for comparison, three ES are under the provisioning services (e.g. food supply, raw materials and freshwater provision), and five from regulating services (e.g. carbon sequestration, sediment retention, flood/landslides control, protection from extreme events and water regulation). Similarly, habitat provision and cultural belief and religious values were selected. Different forest types were chosen at three sites so that the ES supply from bamboo forests could be compared. The research results from the case studies rationalize an expansion of bamboo plantations for economic, social and ecological benefits.

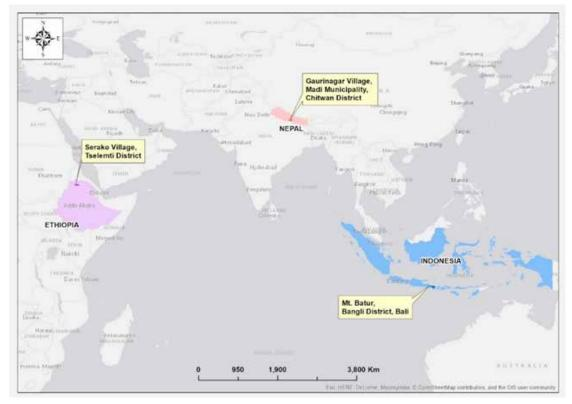


Figure 3. Location of case study sites in Nepal, Indonesia and Ethiopia.

7.1 Case 1: Gaurinagar village, Chitwan District, Nepal

Bamboo forests cover an estimated 63,000 ha in Nepal, and 60% are found in natural forests (ANSAB 2018). However, bamboo plantation practices on private land are also common in Nepal. Nepal is home to 12 genera and more than 53 species of bamboo, where seven species are endemic (ANSAB 2018). Bamboo forests with a growing stock of around 15 million m³ supply three million culms annually, which are mostly consumed locally. For centuries, bamboos have been considered a key source of income generation and are inextricably intertwined with indigenous culture and local knowledge.

We take a case from Gaurinagar village of Madi Municipality, Chitwan (Figure 4). The village was completely inundated in 2010 due to flooding of the Rui River that washed away river banks causing significant property damage. Tonnes of silt and sand were deposited and made land unproductive. To reverse the situation, the local community planted 10,000 bamboo seedlings and created a beautiful bamboo forest (FAO and INBAR 2018). This helped the river return to its original course in Gaurinagar and stabilized the river bank and sediment retention, which rehabilitated 700 ha of land belonging to 70 households (FAO and INBAR 2018). A big chunk of natural forest (a part of the Chitwan National Park) is located at the northern side of the village on the other side of the Rui River, to which people have limited access. There is a nearby planted forest where villagers get timber, firewood and other forest products.

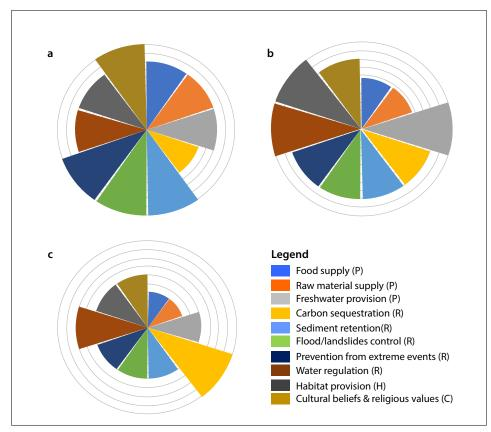


Figure 4. Comparisons of ecosystem service (ES) of various forest types in Gaurinagar assessed qualitatively. These are expressed using Likert scales of 1 to 10, where 1 (the innermost circle) represents the lowest level of ES supply, and 10 (the outermost circle) represents the highest level. (a) Bamboo forests, (b) natural forests, and (c) mixed-planted forest. Abbreviations: 'P'- provisioning services, R – regulating services, H – habitat services, C – cultural services.

These three forest types supply different ES to the villages. While bamboos are planted to protect villages from flood and sediment, local communities also receive food, raw materials and other ES that are comparable with ES supplied by natural and planted forests. Interestingly, the bamboo has also served as wildlife fencing, a sustainable and cost-effective approach to reducing human–wildlife conflict. The bamboo forest, for instance, provides higher ES as regards sediment retention, flood control and religious and cultural values compared to other forest types. On the other hand, natural forest supplied a higher amount of ES regarding water regulation, habitat and freshwater provisions than did bamboo forest and forest plantation. The natural forest, due to its diverse species composition makes it a suitable wildlife habitat. Here, species diversity contributed to water regulation and the provision of freshwater. The bamboo forest also contributed significantly to water regulation. In

contrast; the bamboo forest had a lower potential for carbon sequestration in comparison with the planted and natural forests. In line with results of many studies (e.g. Ly et al. 2012; Yuen et al. 2017), experts opined that the bamboo forest is still young and clumps are not fully grown; thus, they capture less carbon than mature bamboo and natural forests.

7.2 Case 2: Mount Batur, Bali, Indonesia

Bamboo forests cover 2.1 million ha (2% of 93.9 million ha forest land) in Indonesia and is naturally widespread in 30 provinces. Some 135 bamboo species have been recorded, and 70 of them are documented as endemic to Indonesia (Widjaja 1998; MoEF 2018). We take a case from Mt Batur located in Bangli District, Bali Province (Figure 3). The topography of the area includes mountainous, hilly, undulating and flat land and generally receives 2638 mm rainfall per year. The mountains beyond Mt. Batur contain water sources important for the coastal communities of Bali. Bamboo forests extend over about 6000 ha out of 11,536 ha of total forest area. Bamboo has been intricately linked historically with rural livelihoods for use in traditional ceremonies and livelihoods, including as food, construction, musical instrument, handicrafts, furniture and energy (Sujarwo 2018). In addition, there are plenty of Acacia and teak plantations in Mt Batur that supply various raw materials to the local people and industry (MoEF 2013). As bamboo and planted forests can provide valuable insights for forest management in Mt Batur.

Figure 5 illustrates the various types of ES from bamboo and planted forests in Mt Batur. The experts opined that bamboo forests supplied a higher amount of ES in most cases than did planted forests, except for raw materials. The study shows that planted forest provides a higher amount of construction timber (Samsudin 2016) and raw materials for the pulp and paper industries (MoEF 2013). In contrast, bamboo forest provides higher amounts of food than planted forest, in line with the findings of other studies. One study reveals that farmers receives USD 420–700 per hectare from selling shoots to the market. Freshwater provision is also high from bamboo forest due to lower consumption than in planted forest (Widiarti, 2017). Balinese culture beliefs are that old-growth bamboo forest regulates water efficiency better than planted forest. Corroborating these beliefs, one study indicates that bamboo forests store about 90% of rainfall, while many tree species store only 35–40% (Raka et al. 2011).

Bamboo has been used in upstream soil stabilization and is perceived to retain more soil than planted forest. Bamboo's sympodial rhizome root system is ideal for watershed protection, halting land degradation and reducing the erosion rate significantly (Mentari et al. 2018) in comparison with planted forest because planted forests cause high erosion during the harvesting period (Lathifah and Yunianto 2013). Further, this study shows that carbon sequestration capacity of both forests is very similar, and also corroborates the results of many previous studies conducted in Indonesia. For example, bamboo forests and planted forests store carbon in the range of 94–392 tCha–1 and 85–429 tCha–1, respectively (van der Lugt et al. 2018). In contrast, another study finds that bamboo clumps in Bali store about 43.67 tCha–1 (Sujarwo 2016), while fast-growing *Acacia* plantations in West Java store only about 25.4 tCha–1 (Purwitasari 2011) while slow-growing teak in Central Java stores 12–144 tCha–1 with a rotational period of up to 80 years (Lestari 2011).

In addition, bamboo in the study area of Mt. Batur has been used in upstream soil stabilization, water quality improvement, climate change and flood/landslides risk mitigation and raw materials supply for domestic use. Additionally, it also contributes to the promotion of tourism with handicrafts production and restoration of degraded land. Bamboo has been used traditionally by the Balinese community for various purposes, including livelihoods, building construction, medicine, music, and water and soil conservation.

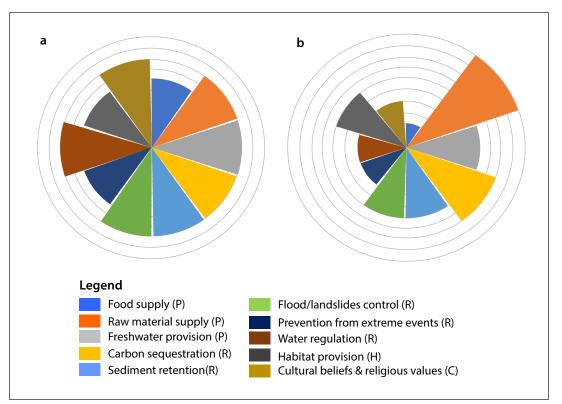


Figure 5. Key ecosystem services (ES) of bamboo and planted forests at Mt Batur assessed qualitatively. These are expressed using a Likert scale from 1 to 10, where 1 (the innermost circle) represents the lowest level, and 10 (the outermost circle) represents the highest level of ES supply: (a) bamboo forests, (b) planted forests.

Research suggests that fast-growing bamboo could provide multiple ES linked with the community's culture and traditions. Bamboo ES are valuable to Balinese tourism, which generates incentives for local government. It draws the attention of the public and private sectors with their investment in landscape restoration activities and could be linked with the payments for ecosystem services (**PES**) mechanism (e.g., Paudyal et al. 2018a).

7.3 Case 3: Sareko Tibia (village) in Northern Ethiopia

Forest in Ethiopia covers 15.7% (17.35 million ha) of the total area (NSDP 2018). Ethiopia is known for its diverse flora and fauna (Bane et al. 2007) including two indigenous bamboo species, highland bamboo (*Arundinaria alpine*) and savanna bamboo (*Oxytenanthera abyssinica*) (Embaye 2003). These two species extend over one million ha, comprising 8.2% of the total forest area of the country (Mulatu and Kindu 2016). These species grow naturally six regions and are confined to the western side of the central highlands in moist and wet lowland agro-climatic zones at 500–1600 m altitude (Bekele-Tesemma 2007; Tesfaye 2006; Mulatu and Kindu 2016).

The case study was conducted at *Serako* Peasant Association (Tabia³), Tselemti District, North-West Tigray, Ethiopia (Figure 3), situated at 1350 m elevation above sea level (TARI 2002). The studied *Tabia* has a total area of 4710 ha with 800 ha cultivated land, and 3910 ha noncultivated land including 2130 ha of woodlands and planted forests (WARD 2014). In the past, bamboo forests were close to extinction in natural forests due to deforestation and forest degradation for agricultural expansion and the demand of fuelwood and timber in the villages. In the 1990s, more than 100 smallholders innovatively planted savanna bamboo within an agroforestry system using a rhizome offset method from the natural forest (Darcha et al.

³ Tibia is the smallest administrative unit of Ethiopia.



Figure 6. Savanna bamboo planted as a homestead agroforestry system in Tselemti District.

2014), and have developed bamboo forests in the villages for multiple benefits (Figure 6). The natural forest also changed to woodland⁴ due to severe degradation. Trees were also planted at many sites to ensure land restoration and fulfill local demand for forest products.

While bamboos have been domesticated to save them from complete extinction in the natural forests, local communities also receive raw materials and other ES from bamboo. Although various forests types supplied different levels of ES, the bamboo forests supply a higher level of ES than planted forests, but less than the woodlands (Figure 7). Woodlands supply all 10 ES in a balanced way, but bamboo and planted forest supply only a few ES at higher levels. Experts state that bamboo forest is effective in controlling flood/landslides, moderating extreme events such as wind and storms, and regulating water. Corroborating our results, one study shows that the soil conservation efficiency of the bamboo forest is 99% compared with bare land (Nune et al. 2013) because bamboo forests are characterized by a complex network of rhizome-root systems which hold soil effectively, prevent soil erosion, control gullies and promote water percolation (Embaye 2003; Desalegn and Tadesse 2015). Our study also shows bamboo forest is highly preferred for fuelwood, traditional house construction and charcoal-making (but not as raw material for timber production) due to its fast-growing habit and because multiple culms in a clump can be used on degraded land (Embaye 2003; Mekonnen et al. 2014). In line with our study result, a few studies indicate that planted forest is better for raw materials, especially timber production, because of its higher timber biomass: the biomass of planted and bamboo forests is 178.8 m³ha⁻¹ and 109 m³ha⁻¹, respectively, from the same area (Nune et al. 2013).

In contrast, woodland forests supply a higher amount of forage, that corroborates the results of other studies. Total fodder yield of woodland is more than one million tonnes, while bamboo supply is only 52,017 tonnes annually (Nune et al. 2013). Similarly, mixed-planted forests provide a higher amount of carbon stock and carbon sequestration. In line with the result, the existing study shows that the total carbon stock of planted forests is 61.52 million tonnes while bamboo forests have only 53 million tonnes from the same area (Moges et al. 2010). However, the accumulation of carbon in bamboo over a short period makes it preferable for different carbon credit projects and benefits communities' use of bamboo species in environmental rehabilitation.

In conclusion, despite the vast resource provided by bamboos in Ethiopia, the socioeconomic contribution to local livelihood improvement remains minimal because it is only used domestically. Because bamboo is a fast-growing species and adapts to the harsh environment, people prefer it. Thus, projects are likely to pay more attention at it for the rehabilitation of degraded areas, and for construction, fodder, firewood and charcoal, carbon sequestration and waste purification.

⁴ Woodland is characterized by drought-resistant trees and shrubs, either deciduous or with small, evergreen leaves occurring between 900 and 1900 m.

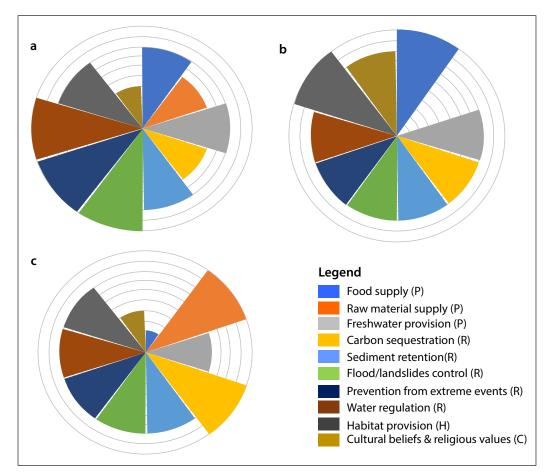


Figure 7. Comparisons of ecosystem services (ES) of various forest types in Sareko village assessed qualitatively. These are expressed using a Likert scale from 1 to 10, where 1 (the innermost ring) represents the lowest level of ES supply, and 10 (the outermost ring) represents the highest level of ES supply: (a) bamboo forests, (b) woodlands, and (c) mixed-planted forest.

7.4 Synthesis of three cases

The case studies presented above offer a wide range of similarities and differences in supplying bamboo ES from across Africa and Asia. Cases confirm that the primary purpose of bamboo plantations is for the restoration of degraded land and supplying raw materials for subsistence livelihoods at each site. However, bamboo forest has mostly unrealized potential to provide other significant ES to society at local to global scales. Although there is diversity, there are several clear findings from the case studies. The study shows that bamboo forests provide many ES besides the raw materials that other forest types supply. In general, bamboo forests offer higher amounts of ES than do degraded forest and planted forest. Only natural forest supplies some of the ES more than bamboo forests do.

In a comparison of ES from bamboo forests, soil/flood control, sediment retention, protection of village from extremes, carbon sequestration and carbon stock are considered highly preferable ES at three sites (Table 4). Similarly, improved water regulation and freshwater provision are also considered critical bamboo ES of the studied sites. In Nepal, bamboo has been planted to control floods from the Rui River and provide natural fencing to prevent wild animals entering the village from the adjoining Chitwan National Park. Forage supply is considered important in Ethiopia, while Nepal and Indonesia are highly connected culturally with bamboo forest. Research shows that bamboo has been planted for prevention from extreme events in Nepal and Ethiopia. In contrast, food supply, prevention from extreme events and habitat provision in Indonesia and carbon sequestration in Nepal are given a little priority in the management of bamboo forests.

Ecosystem services	Relative availability of ES supply capacity from bamboo forests at the case study sites					
	Gaurinagar, Nepal	Mt Batur, Bali, Indonesia	Sareko village, Northern Ethiopia			
Food supply	8	6	-			
Raw material supply	8	8	6			
Freshwater provision	8	8	8			
Carbon sequestration	6	8	6			
Sediment retention	10	8	8			
Flood/Landslides control	10	8	10			
Prevention of extreme events	10	6	10			
Water regulation	8	8	10			
Habitat provision	8	6	8			
Cultural beliefs and religious values	10	8	4			

Table 4. Capacity of ecosystem services (ES) supply of bamboo forests. These are expressed from 1 to 10 on a Likert scale, where 1 represents the lowest level of ES supply, and 10 represents the highest level of ES supply capacity.

There are several lessons that can be drawn from these examples and are useful for assessment and valuation of bamboo ES. These cases confirm the role of the bamboo forest in providing key ES with local and global benefits. Expanding bamboo plantations can be one of the cheapest ways of reversing land degradation and is appropriate for meeting global restoration goals. At the same time, bamboo provides a variety of ES comparable with other forest types. Most importantly, bamboo is considered an alternative to forest trees globally and can provide raw material domestically and industrially at cheaper cost. This study reveals that bamboo would be a better replacement in plantation forestry (as opposed to planting other trees species) if we could not promote natural forests. Another important lesson is that bamboo is a fast-growing species and adapts to harsh environments, people prefer it and projects are likely to pay more attention at it for the rehabilitation of degraded area. It also provides benefits to the community of equally or sometimes higher value than the natural and planted forests, such as for construction materials, fodder, food, sediment retention, carbon sequestration and water regulation. Given the potential for bamboo to act as an essential carbon sink, there is a need for greater integration of bamboo into national and international policies and mechanisms aimed at managing the effects of global climate change. Bamboo is vital for landscape restoration in providing incentives for the participation of local communities.

8 Final remarks

The proposed framework helps to identify and assess ES provided by bamboo forests. The framework is divided into three components, viz. bamboo forest management, provision of various ES and approaches to ES assessment. This allows us to assess the management status of bamboo forests and qualitatively and quantitatively assess the corresponding ES. Given the significant potential of bamboo forests in providing multiple ES, the framework provides a broad outline and guidance on ES assessment from bamboo forests.

This framework may not be equally applicable to all bamboo forests in different localities and contexts. Hence, the framework requires testing across diverse geographic locations. Unlike the similar framework prepared for monoculture/planted pine forests, it involves more complexity in applying it in the field. Bamboo forests are rarely found as standalone forests; rather, they are widely distributed either in forests or on agricultural land in combination with other trees species or agricultural crops. These forests might be either planted bamboo forest or naturally grown bamboo forests. Therefore, proper care should be taken while applying the framework in the field; otherwise, it might create issues of double-counting while assessing the bamboo forests. The complexity of bamboo forests in various locations and associated ES have also been illustrated in the case studies from Nepal, Indonesia and Ethiopia in earlier sections.

While acknowledging the complexity associated with ES assessment of bamboo forests, we reiterate that the guiding framework provided here is intended to help enable users design an appropriate assessment approach that is suitable for particular situations, contexts and localities. Furthermore, this framework is also expected to serve as a basis for participatory stakeholder engagement and discussion, and to promote transparency while assessing ES and preparing a management plan for bamboo forests. Effective planning and management right from the beginning while taking into account management objectives, local needs, land-use practices, adaptive management and stakeholder engagement are key to the success of bamboo forests so that we can harness an optimum level of ES and reduce and associated negative impacts. For example, if a massive bamboo plantation is planted in a productive agriculture field, it will reduce the land available for a food crop, agriculture productivity, and consequently lead to the problem of food insecurity because agricultural land provides more food than do bamboo forests. For this, the framework is expected to guide planners and managers for the assessment and management of ES of bamboo forests both at local and broad landscape levels.

References

- Ahammad R, Stacey N and Sunderland TCH. 2019. Use and perceived the importance of forest ecosystem services in rural livelihoods of Chittagong Hill Tracts, Bangladesh. *Ecosystem Services* 35:87–98. https://doi.org/10.1016/j.ecoser.2018.11.009
- [ANSAB] Asia Network for Sustainable Agriculture and Bioresources. 2018. Bamboo and Rattan. Accessed 12 March 2019. http://www.ansab.org/mis/bamboo-and-rattan/
- Arinasa IBK and Peneng IN. 2013. Jenis-Jenis Bambu di Bali dan Potensinya. LIPI Press.
- Bajracharya MS, Rajbhandary S and Das AN. 2013. Socio-economic impacts of bamboo enterprises in the Mid-hills of Nepal: A case study on Pahari community at Badikhel Village, Lalitpur. *Banko Janakari* 22(2):19–25. https://doi.org/10.3126/banko.v22i2.9195
- Bane J, Nune S, Development R, Mekonnen A and Bluffstone R. 2007. Policies to increase forest cover in Ethiopia.
- Bar-Iilan J. 2018. Tale of three databases: The implication of coverage demonstrated for a sample query. *Frontiers in Research Metrics and Analytics* 3:6. https://doi.org/10.3389/frma.2018.00006
- Baral H, Guariguata MR and Keenan RJ. 2016. A proposed framework for assessing ecosystem goods and services from planted forests. *Ecosystem Services* 22:260–68. https://doi.org/10.1016/j. ecoser.2016.10.002
- Baral H, Jaung W, Bhatta LD, Phuntsho S, Sharma S, Paudyal K, Zarandian A, Sears RR, Sharma R, Dorji T and Artati Y. 2017. *Approaches and tools for assessing mountain forest ecosystem services*. Working Paper 235. Bogor, Indonesia: CIFOR. https://doi.org/10.17528/cifor/006755
- Baral H, Keenan RJ, Fox JC, Stork NE and Kasel S. 2013. Spatial assessment of ecosystem goods and services in complex production landscapes: A case study from south-eastern Australia. *Ecological Complexity* 13:35–45. https://doi.org/10.1016/j.ecocom.2012.11.001
- Baral H, Keenan RJ, Stork NE and Kasel S. 2014. Measuring and managing ecosystem goods and services in changing landscapes: a south-east Australian perspective. *Journal of Environmental Planning and Management* 57:961–83. https://doi.org/10.1080/09640568.2013.824872
- Basumatary A, Middha SK, Usha T, Brahma BK and Goyal AK. 2015. Bamboo, as potential sources of food security, economic prosperity and ecological security in north-east India: An overview. *Research in Plant Biology* 5:17–23.
- Bekele-Tesemma A. 2007. Useful trees and shrubs of Ethiopia.
- Bhatta LD, Chaudhary S, Pandit A, Baral H and Das PJ. 2016. Ecosystem service changes and livelihood impacts in the Maguri-Motapung Wetlands of Assam, India. Land 5:15. https://doi.org/10.3390/land5020015
- Bock F. 2014. Green gold of Africa Can growing native bamboo in Ethiopia become a commercially viable business? *The Forestry Chronicle* 90:628–35. https://doi.org/10.5558/tfc2014-127
- Brockerhoff EG, Jactel H, Parrotta JA and Ferraz SFB. 2013. Role of eucalypt and other planted forests in biodiversity conservation and the provision of biodiversity-related ecosystem services. *Forest Ecology and Management* 301:43–50. https://doi.org/10.1016/j.foreco.2012.09.018
- Buckingham K. 2014. Bamboo: The secret weapon in forest and landscape restoration? Washington, DC: World Resources Institute. Accessed 25 February 2019. https://www.wri.org/blog/2014/02/ bamboo-secret-weapon-forest-and-landscape-restoration
- Buckingham KC, Wu L and Lou Y. 2014. Can't see the (bamboo) forest for the trees: examining bamboo's fit within international forestry institutions. *Ambio* 43:770–78. https://doi.org/10.1007/s13280-013-0466-7
- Burnham JF. 2006. Scopus database: a review. *Biomedical Digital Libraries* 3:1–8. https://doi. org/10.1186/1742-5581-3-1
- Canavan S, Richardson DM, Visser V, Le Roux JJ, Vorontsova MS and Wilson JRU. 2017. The global distribution of bamboos: assessing correlates of introduction and invasion. *AoB PLANTS* 9(1):plw078. https://doi.org/10.1093/aobpla/plw078

Chaowana P. 2013. Bamboo: An alternative raw material for wood and wood-based composites. *Journal of Materials Science Research* 2:90–102. https://doi.org/10.5539/jmsr.v2n2p90

- Chen X, Zhang X, Zhang Y, Booth T and He X. 2009. Changes in carbon stocks in bamboo stands in China during 100 years. *Forest Ecology and Management* 258:1489–96. https://doi.org/10.1016/j. foreco.2009.06.051
- Chin KL, Ibrahim S, Hakeem KR, San Hang P, Lee SH and Lila MAM. 2017. Bioenergy production from bamboo: potential source from Malaysia's perspective. *BioResources* 12:6844–67.
- Chongtham N, Bisht MS and Haorongbam S. 2011. Nutritional properties of bamboo shoots: potential and prospects for utilization as a health food. *Comprehensive Reviews in Food Science and Food Safety* 10:153–69. https://doi.org/10.1111/j.1541-4337.2011.00147.x
- Choudhury D, Sahu JK and Sharma GD. 2012. Value addition to bamboo shoots: A review. *Journal of Food Science and Technology* 49:407–14. https://doi.org/10.1007/s13197-011-0379-z
- Coggins CR. 2000. Wildlife conservation and bamboo management in China's southeast uplands. *The Geographical Review* 90:83–111. https://doi.org/10.2307/216176
- Costanza R, de Groot R, Sutton P, van der Ploeg S, Anderson SJ, Kubiszewski I, Farber S and Turner RK. 2014. Changes in the global value of ecosystem services. *Global Environmental Change* 26:152–58. https://doi.org/10.1016/j.gloenvcha.2014.04.002
- D'Amato D, Malkamaki A, Hogarth NJ and Baral H. 2017. A descriptive plantation typology and coding system to aid the analysis of ecological and socio-economic outcomes. *Current Forestry Reports* 3:296–307. https://doi.org/10.1007/s40725-017-0066-z
- Dai EF, Wang XL, Zhu JJ and Xi WM. 2017. Quantifying ecosystem service trade-offs for plantation forest management to benefit provisioning and regulating services. *Ecology and Evolution* 7:7807–21. https://doi.org/10.1002/ece3.3286
- Darcha G, Birhane E and Abadi N. 2014. *Examining plant diversity, carbon sequestration potential and* socio-economic contribution of Oxytenanthera abyssinica based homestead Agroforestry system: A case study from Tselemti Woreda, North Western Tigray, Ethiopia. Merkelle, Mekelle University.
- Das S and Saha M. 2013. Preparation of carbon nanosphere from bamboo and its use in water purification. *Current Trends in Technology and Science* 2:174–77.
- de Groot RS and van der Meer PJ. 2010. Quantifying and valuing goods and services provided by plantation forests. *In* Bauhus J, van der Meer PJ and Kanninen M, eds. *Ecosystem Goods and Services from Plantation Forests*. London, Great Britain: Earthscan. 16–42.
- Desalegn G and Tadesse W. 2015. Resource potential of bamboo, challenges and future directions towards sustainable management and utilization in Ethiopia. *Resource Communication* 23:294–99.
- Easton G. 2010. Critical realism in case study research. *Industrial Marketing Management* 39:118–28. https://doi.org/10.1016/j.indmarman.2008.06.004
- Effah B, Boampong E, Asibey O, Pongo NA and Nkrumah A. 2014. Small and medium bamboo and rattan enterprises in economic empowerment in Kumasi: perspectives of producers. *Journal of Social Economics* 1:11–21.
- Embaye K. 2003. Ecological aspects and resource management of bamboo forests in Ethiopia. Doctoral thesis, Swedish University of Agricultural Sciences, Uppsala (https://www.researchgate. net/publication/34995173_Ecological_aspects_and_resource_management_of_bamboo_forests_ in Ethiopia / Viewed on 12 Dec 2018)
- Embaye K. 2000. The indigenous bamboo forests of Ethiopia: An overview. *AMBIO: A Journal of the Human Environment* 29(8):518–21. https://doi.org/10.1579/0044-7447-29.8.518
- Falagas ME, Pitsouni EI, Malietzis G and Pappas G. 2008. Comparison of PubMed, Scopus, Web of Science, and Google Scholar: strengths and weaknesses. *The FASEB Journal* 22, 338–42. https:// doi.org/10.1096/fj.07-9492LSF
- [FAO] Food and Agriculture Organization of the United Nations. 2010. Global forest resources assessment 2010: main report. Food and Agriculture Organization of the United Nations: FAO Forestry Paper 163.
- [FAO and INBAR] Food and Agriculture Organization of the United Nations and International Bamboo and Rattan Organisation. 2018. *Bamboo for land restoration*. INBAR Policy Synthesis Report 4. Beijing, China: INBAR.

- Ferraz SFB, de Paula Lima W and Bozetti Rodrigues C. 2013. Managing forest plantation landscapes for water conservation. *Forest Ecology and Management* 301:58–66. https://doi.org/10.1016/j. foreco.2012.10.015
- Fisher JA, Patenaude G, Giri K, Lewis K, Meir P, Pinho P, Rounsevell MDA and Williams M. 2014. Understanding the relationships between ecosystem services and poverty alleviation: A conceptual framework. *Ecosystem Services* 7:34–45. https://doi.org/10.1016/j.ecoser.2013.08.002
- Gamfeldt L, Snall T, Bagchi R, Jonsson M, Gustafsson L, Kjellander P, Ruiz-Jaen MC, Froberg M, Stendahl J, Philipson CD, Mikusinski G, Andersson E, Westerlund B, Andren H, Moberg F, Moen J and Bengtsson J. 2013. Higher levels of multiple ecosystem services are found in forests with more tree species. *Nature Communications* 4:1340. https://doi.org/10.1038/ncomms2328
- Gang LOU. 2018. The application of bamboo elements in "New Chinese-Style" landscape design. *Journal of Landscape Research* 10.
- Gu L, Wu W, Ji W, Zhou M, Xu L and Zhu W. 2019. Evaluating the performance of bamboo forests managed for carbon sequestration and other co-benefits in Suichang and Anji, China. *Forest Policy and Economics* 106:101947. https://doi.org/10.1016/j.forpol.2019.101947
- Guest G, MacQueen K and Namey E. 2012. *Introduction to Applied Thematic Analysis*. Thousand Oaks: Sage Publications Inc.
- Gupta A and Kumar A. 2008. Potential of bamboo in sustainable development. *Asia Pacific Journal of Management Research and Innovation* 4:100–107. https://doi.org/10.1177/097324700800400312
- Harrison H, Birks M, Franklin R and Mills J. 2017. Case study research: foundations and methodological orientations. *Forum: Qualitative Social Research* 18:19.
- Hayha T, Paolo P, Paletto A and Fath BD. 2015. Assessing , valuing , and mapping ecosystem services in Alpine forests. *Ecosystem Services* 14:12–23. https://doi.org/10.1016/j.ecoser.2015.03.001
- Hogarth NJ and Belcher B. 2013. The contribution of bamboo to household income and rural livelihoods in a poor and mountainous county in Guangxi, China. *International Forestry Review* 15:71–81. https://doi.org/10.1505/146554813805927237
- Ilstedt U, Bargues Tobella A, Bazie HR, Bayala J, Verbeeten E, Nyberg G, Sanou J, Benegas L, Murdiyarso D, Laudon H, Sheil D and Malmer A. 2016. Intermediate tree cover can maximize groundwater recharge in the seasonally dry tropics. *Scientific Reports* 6:1–12. https://doi. org/10.1038/srep21930
- [INBAR] International Bamboo and Rattan Organisation. 2019a. *Bamboo facts: what makes bamboo a strategic resource for green economy development?* Accessed 7 August 2019. https://www.inbar. int/bamboo-facts-what-makes-bamboo-a-strategic-resource-for-green-economy-development/
- [INBAR] International Bamboo and Rattan Organisation. 2019b. *Global assessment of bamboo and rattan for green development*. Accessed 12 June 2019. https://www.inbar.int/gabar/#1
- [INBAR] International Bamboo and Rattan Organisation. 2015. GABAR at COP21 Global assessment of bamboo and rattan. Accessed 12 June 2019. https://www.inbar.int/gabar-at-cop21-global-assessment-of-bamboo-and-rattan/
- [INBAR] International Bamboo and Rattan Organisation. 2006. *The partnership for a better world—strategy to the year 2015*. Beijing, China: International Bamboo and Rattan Organisation (INBAR).
- Jacobs DF, Oliet JA, Aronson J, Bolte A, Bullock JM, Donoso PJ, Landhäusser SM, Madsen P, Peng S, Rey-Benayas JM and Weber JC. 2015. Restoring forests: What constitutes success in the twentyfirst century? *New Forests* 46:601–14. https://doi.org/10.1007/s11056-015-9513-5

Jiang Z, ed. 2007. Bamboo and Rattan in the World, 86. Beijing: China Forestry Publishing House.

- Kroeger T and Casey F. 2007. An assessment of market-based approaches to providing ecosystem services on agricultural lands. *Ecological Economics* 64:321–32. https://doi.org/10.1016/j. ecolecon.2007.07.021
- Kulkarni AV, Aziz B, Shams I and Busse JW. 2009. Comparisons of citations in Web of Science, Scopus, and Google Scholar for articles published in general medical journals. *Journal of the American Medical Association* 302:1092–96.
- Ladapo HL, Bello OO and Bello RO. 2017. Utilization of vast Nigeria's bamboo resources for economic growth: a review. *Journal of Research in Forestry, Wildlife and Environment* 9:29–35.

- Lathifah DH and Yunianto T. 2013. Hubungan Antara Fungsi Tutupan Vegetasi Dan Tingkat Erosi Das Secang Kabupaten Kulonprogo. *Jurnal Bumi Indonesia* 2.
- Lei J. 2001. A development strategy for bamboo resource and industry in China. *In* Zhu Z, ed. *Sustainable Development of the Bamboo and Rattan Sectors in Tropical China*. Beijing: China Forestry Publishing House. 1–18.

Lestari WS. 2011. Model Simpanan Karbon pada Hutan dan Mebel Jati di Jepara. IPB University.

- Li P, Zhou G, Du H, Lu D, Mo L, Xu X, Shi Y and Zhou Y. 2015. Current and potential carbon stocks in Moso bamboo forests in China. *Journal of Environmental Management* 156:89–96. https://doi. org/10.1016/j.jenvman.2015.03.030
- Liese W. 2009. Bamboo as carbon sink-fact or fiction? Journal of Bamboo and Rattan 8:103-14.
- Liese W, Welling J and Tang TKH. 2015. Utilization of bamboo. *In Bamboo*. Cham, Switzerland: Springer. pp. 299–346.
- Lin W, Yang F, Zhou L, Xu J-G and Zhang XQ. 2017. Using modified Soil Conservation Service curve number method to simulate the role of forest in flood control in the upper reach of the Tingjiang River in China. *Journal of Mountain Science* 14:1–14. https://doi.org/10.1007/s11629-016-3945-z
- Linderman M, Bearer S, An L, Tan Y, Ouyang Z and Liu J. 2005. The effects of understory bamboo on broad-scale estimates of giant panda habitat. *Biological Conservation* 121:383–90. https://doi.org/10.1016/j.biocon.2004.05.011
- Ling M, Christensen M, Donnison A, Belmonte KD and Brown C. 2016. *Scoping study to inform the Global Assessment of Bamboo and Rattan (GABAR)*. Cambridge, UK: UN Environment World Conservation Monitoring Centre (UNEP-WCMC). Accessed 12 June 2019. https://www.inbar.int/wp-content/uploads/2017/05/GABAR-Scoping-Study-1.pdf
- Liu W, Hui C, Wang F, Wang M and Liu G. 2018. Review of the resources and utilization of bamboo in China. *In Bamboo-Current and Future Prospects*. IntechOpen (https://www.researchgate.net/ publication/325458602_Review_of_the_Resources_and_Utilization_of_Bamboo_in_China/ fulltext/5b0f46feaca2725783f40fbe/Review-of-the-Resources-and-Utilization-of-Bamboo-in-China.pdf. Viewed on 21 July 2019)
- Lobovikov M, Lou Y, Schoene D and Widenoja R. 2009. *The poor man's carbon sink: bamboo in climate change and poverty alleviation*. Non-Wood Forest Products. Working Document No. 8. INBAR/FAO, Beijing, China. Accessed 18 December 2018. http://www.fao.org/tempref/docrep/fao/012/k6887e/k6887e00.pdf
- Lobovikov M, Paudel S, Piazza M, Ren H and Wu J. 2007. World bamboo resources: A thematic study prepared in the framework of the Global Forest Resources Assessment 2005. Non-Wood Forest Products 18. INBAR-FAO. Accessed 18 December 2018. http://www.fao.org/3/a-a1243e.pdf
- Ly P, Pillot D, Lamballe P and de Neergaard A. 2012. Evaluation of bamboo as an alternative cropping strategy in the northern central upland of Vietnam: Above-ground carbon fixing capacity, accumulation of soil organic carbon, and socio-economic aspects. *Agriculture, Ecosystems and Environment* 149:80–90. https://doi.org/10.1016/j.agee.2011.12.013
- [MEA]Millennium Ecosystem Assessment. 2005. *Ecosystems and Human Well-being: Synthesis*. Washington, DC: Island Press.
- Mekonnen Z, Worku A, Yohannes T, Alebachew M, Teketay D and Kassa H. 2014. Bamboo resources in Ethiopia : Their value chain and contribution to livelihoods. *Ethnobotany Research & Applications* 12:511–24.
- Mentari M, Mulyaningsih T and Aryanti E. 2018. The identification of bamboo at Kedome Sub Watershed East Lombok and its alternatives conservation for the river buffer zones. *Jurnal Penelitian Pengelolaan Daerah Aliran Sungai* 2:111–22.
- Miura S, Amacher M, Hofer T, San-Miguel-Ayanz J, Ernawati and Thackway R. 2015. Protective functions and ecosystem services of global forests in the past quarter-century. *Forest Ecology and Management* 352:35–46. https://doi.org/10.1016/j.foreco.2015.03.039
- [MoEF] Ministry of Environment and Forestry. 2018. The State of Indonesia's Forests 2018. Jakarta: Ministry of Environment and Forestry (MoEF), Republic of Indonesia. Accessed 01 December 2018. http://perpustakaan.bappenas.go.id/lontar/file?file=digital/191959-%5B_Konten_%5D-Konten%20E2337.pdf

- [MoEF] Ministry of Environment and Forestry. 2013. *Model Capacity Building for Efficient and Sustainable Utilization of Bamboo Resources in Indonesia*. Jakarta: The Ministry of Environment and Forestry (MoEF), Republic of Indonesia.
- Moges Y, Eshetu Z and Nune S. 2010. Ethiopian forest resources: current status and future management options in view of access to carbon finances (https://www.unredd.net/documents/ un-redd-partner-countries-181/africa-335/ethiopia-1126/studies-and-publications-1145/5648ethiopian-forest-resources-current-status-and-future-management-options-in-view-of-access-tocarbon-finances-5648.html) Accessed 20 June 2019.
- Mulatu Y and Kindu M. 2016. Status of bamboo resource development, utilization, and research in Ethiopia: A review. *Ethiopian Journal of Natural Resources* 1: 79–98.
- Nath AJ, Lal R and Das AK. 2015. Managing woody bamboos for carbon farming and carbon trading. *Global Ecology and Conservation* 3:654–63.
- Nath AJ, Sileshi GW and Das AK. 2018. Bamboo based family forests offer opportunities for biomass production and carbon farming in North East India. *Land Use Policy* 75:191–200. https://doi.org/10.1016/j.landusepol.2018.03.041
- Nath S, Das R, Chandra R and Sinha A. 2009. Bamboo based agroforestry for marginal lands with special reference to productivity, Market Trend and Economy. http://citeseerx.ist.psu.edu/viewdoc/download?doi=10.1.1.564.1866&rep=rep1&type=pdf (accessed on 22 June 2019)
- Nune, S., Kassie, M., Mungatana, E., 2013. Forest Resource Accounts for Ethiopia, in: Hassan, R.M., Mungatana, E.D. (Eds.), Implementing Environmental Accounts: Case Studies from Eastern and Southern Africa, Eco-Efficiency in Industry and Science 28. Springer Science+Business Media Dordrecht 2013. https://doi.org/10.1007/978-94-007-5323-5
- Ostrom E. 2009. A general framework for analyzing sustainability of social-ecological systems. *Science* 325:419–22. https://doi.org/10.1126/science.1172133
- Panee J. 2015. Potential medicinal application and toxicity evaluation of extracts from bamboo plants. *Journal of Medicinal Plant Research* 9:681–92.
- Partey ST, Sarfo DA, Frith O, Kwaku M and Thevathasan NV. 2017. Potentials of bamboo-based agroforestry for sustainable development in Sub-Saharan Africa: A review. *Agricultural Research* 6:22–32. https://doi.org/10.1007/s40003-017-0244-z
- Paudyal K, Baral H, Bhandari SP, Bhandari A and Keenan RJ. 2019. Spatial assessment of the impact of land use and land cover change on supply of ecosystem services in Phewa watershed, Nepal. *Ecosystem Services* 36:100895.
- Paudyal K, Baral H, Bhandari S and Keenan RJ. 2018a. Design considerations in supporting payments for ecosystem services from community-managed forests in Nepal. *Ecosystem Services* 20, 61–72. https://doi.org/10.1016/j.ecoser.2018.01.016
- Paudyal K, Baral H, Burkhard B, Bhandari SP and Keenan RJ. 2015. Participatory assessment and mapping of ecosystem services in a data-poor region: Case study of community-managed forests in central Nepal. *Ecosystem Services* 13:81–92. https://doi.org/10.1016/j.ecoser.2015.01.007
- Paudyal K, Baral H and Keenan RJ. 2018b. Assessing social values of ecosystem services in the Phewa Lake Watershed, Nepal. *Forest Policy and Economics* 90:67–81. https://doi.org/10.1016/j. forpol.2018.01.011
- Paudyal K, Baral H, Lowell K and Keenan R.J. 2017a. Ecosystem services from community-based forestry in Nepal: Realising local and global benefits. *Land Use Policy* 63:342–55. https://doi. org/10.1016/j.landusepol.2017.01.046
- Paudyal K, Putzel L, Baral H, Chaudhary S, Sharma R, Bhandari S, Poudel I and Keenan RJ. 2017b. From denuded to green mountains: process and motivating factors of forest landscape restoration in Phewa Lake watershed, Nepal. *International Forestry Review* 19:75–87.
- Phimmachanh S, Ying Z and Beckline M. 2015. Bamboo resources utilization: a potential source of income to support rural livelihoods. *Applied Ecology and Environmental Sciences* 3:176–83.
- Power AG. 2010. Ecosystem services and agriculture: tradeoffs and synergies. *Philosophical Transactionals of the Royal Society B* 365:2959–71. https://doi.org/10.1098/rstb.2010.0143
- Purwitasari H. 2011. Model Persamaan Alometrik Biomassa dan Massa Karbon Pohon Akasia Mangium (Acacia mangium Willd.). IPB University.

- Raka IDN, Wiswata IGN and Budiasa IM. 2011. Bamboo preservation as land rehabilitation and soil conservation efforts in the area around the springs of marginal land in East Bali. (in Bahasa Indonesia). *Agrimeta: Jurnal pertanian berbasis keseimbangan ekosistem* 1:11–21. https://media. neliti.com/media/publications/90074-ID-pelestarian-tanaman-bambu-sebagai-upaya.pdf
- Ramanayake S. 2017. *Make way for bamboo, the plant for the future*. Inter Press Service News Agency. Accessed 15 September 2019. http://www.ipsnews.net/2017/02/make-way-for-bamboo-the-plant-for-the-future/
- Rebelo C and Buckingham K. 2015. Bamboo: the opportunities for forest and landscape restoration. *Unasylva* 66:91–98.
- Reij C and Winterbottom R. 2017. Can We Restore 350 Million Hectares by 2030? World Resources Institute. Accessed 21 June 2019. https://www.wri.org/blog/2017/02/can-we-restore-350-millionhectares-2030
- Rosenthal A, Verutes G, Mckenzie E, Arkema KK, Bremer LL, Olwero N and Vogl AL. 2014. Process matters: a framework for conducting decision-relevant assessments of ecosystem services. *International Journal of Biodiversity Science, Ecosystem Services & Management* 11(3):37–41. https://doi.org/10.1080/21513732.2014.966149
- Samsudin YB. 2016. Policies, Drivers, and Land-Use Trends in Industrial Forest Plantation Development in Indonesia. Michigan State University.
- Satya S, Bal LM. Singhal P and Naik SN. 2010. Bamboo shoot processing: food quality and safety aspect (a review). *Trends in Food Science and Technology* 21:181–89. https://doi.org/10.1016/j. tifs.2009.11.002
- Shananker RU, Ganeshaiah KN, Srinivasan K, Rao VR and Hong LT. 2004. Bamboos and rattans of the Western Ghats. Population Biology, Socio-economics and Conservation Strategies, Ashoka Trust for Research in Ecology and the Environment (ATREE).
- Sharma ML and Nirmala C. 2015. *Bamboo diversity of India: An update*. Presentation, 10th World Bamboo Congress, Korea; Damyang, Korea, 17–22 September 2015. Plymouth, MA, USA: World Bamboo Organization. 1–12.
- Sharma P, Saikia P and Sarma K. 2016. Diversity, Uses and in vitro propagation of different bamboos of Sonitpur District, Assam. *Journal of Ecosystem & Ecography* 6:1000184.
- Sharma R, Wahono J and Baral H. 2018. Bamboo as an alternative bioenergy crop and powerful ally for land restoration in Indonesia. *Sustainability* (Switzerland) 10:4367. https://doi.org/10.3390/ su10124367
- Sharma SK, Baral H, Laumonier Y, Okarda B, Komarudin H, Purnomo H and Pacheco P. 2018. An analysis of multiple ecosystem services under future oil palm expansion scenarios in Central and West Kalimantan, Indonesia. Occasional Paper 187. Bogor, Indonesia: CIFOR.
- Shinohara Y, Kume T, Ichihashi R and Komatsu H. 2014. Moso-bamboo forests in Japan: What are the effects of their area expansion on ecosystem services? *Journal of the Japanese Forest Society* 96:351–61. https://doi.org/10.4005/jjfs.96.351
- Sitas N, Prozesky HE, Esler KJ and Reyers B. 2014. Opportunities and challenges for mainstreaming ecosystem services in development planning: perspectives from a landscape level. *Landscape Ecology* 29:1315–31. https://doi.org/10.1007/s10980-013-9952-3
- Sohel MSI, Alamgir M, Akhter S and Rahman M. 2015. Carbon storage in a bamboo (*Bambusa vulgaris*) plantation in the degraded tropical forests: Implications for policy development. *Land Use Policy* 49:142–51. https://doi.org/10.1016/j.landusepol.2015.07.011
- Song X, Zhou G, Jiang H, Yu S, Fu J, Li W, Wang W, Ma Z and Peng C. 2011. Carbon sequestration by Chinese bamboo forests and their ecological benefits: assessment of potential, problems, and future challenges. *Environmental Reviews* 19:418–28. https://doi.org/10.1139/a11-015
- Sujarwo W. 2018. Bamboo resources, cultural values, and ex-situ conservation in Bali, Indonesia. *Reinwardtia* 17:65. https://doi.org/10.14203/reinwardtia.v17i1.3569
- Sujarwo W. 2016. Stand biomass and carbon storage of bamboo forest in Penglipuran traditional village, Bali (Indonesia). *Journal of Forestry Research* 27:913–17. https://doi.org/10.1007/s11676-016-0227-0

- Sujarwo W. 2015. Do the bamboo forests create a new spring. *Magazine of the American Bamboo Society* 36:7–8.
- Sun YH, Zhang HJ, Cheng JH, Wang YJ, Shi J and Cheng Y. 2006. Soil characteristics and water conservation of different forest types in Jinyun Mountain. *Journal of Soil and Water Conservation* 2.
- Tardio G, Mickovski SB, Rauch HP, Fernandes JP and Acharya, MS. 2018. The use of bamboo for erosion control and slope stabilization: soil bioengineering works, bamboo current and future prospects. IntechOpen. doi: 10.5772/intechopen.75626
- Tardio G, Mickovski SB, Stokes A and Devkota S. 2017. Bamboo structures as a resilient erosion control measure. *Proceedings of the Institution of Civil Engineers – Forensic Engineering* 170:72– 83. https://doi.org/10.1680/jfoen.16.00033
- [TARI] Tigray Agricultural Research Institute. 2002. *Proceeding of Annual Research Review*. Mekelle, Ethiopia: Tigray Agricultural Research Institute (TARI).
- [TEEB] The Economics of Ecosystems and Biodiversity. 2010. *The Economics of Ecosystems and Biodiversity: Mainstreaming the economics of Nature: A synthesis of the approach, conclusions and recommendations of TEEB, Environment.* https://doi.org/Project Code C08-0170-0062, 69 pp.
- Teng J, Xiang T, Huang Z, Wu J, Jiang P, Meng C, Li Y and Fuhrmann JJ. 2016. Spatial distribution and variability of carbon storage in different sympodial bamboo species in China. *Journal of Environmental Management* 168:46–52. https://doi.org/10.1016/j.jenvman.2015.11.034
- Thokchom A and Yadava PS. 2015. Comparing aboveground carbon sequestration between bamboo forest and *Dipterocarpus* forests of Manipur, North East India. *International Journal of Ecology and Environmental Sciences* 41:33–42.
- Troy Mera FA and Xu C. 2014. Plantation management and bamboo resource economics in China. *Ciencia y Tecnologia* 7:1–12. https://doi.org/10.18779/cyt.v7i1.181
- Tuckett AG. 2005. Applying thematic analysis theory to practice: A researcher's experience. *Contemporary Nurse* 19:75–87.
- [UNEP] United Nations Environment Programme. 2019. New UN Decade on Ecosystem Restoration offers unparalleled opportunity for job creation, food security and addressing climate change. Accessed 29 August 2019. https://www.unenvironment.org/news-and-stories/press-release/newun-decade-ecosystem-restoration-offers-unparalleled-opportunity
- van der Lugt P, Long TT and King C. 2018. *Carbon Sequestration and Carbon Emissions Reduction through Bamboo Forests and Products*. Beijing, China: International Network for Bamboo and Rattan (INBAR).
- Wangchuk J, Choden K, Sears RR and Baral H. 2019. Ecosystem services from forest management units in Eastern and Central Bhutan. Working Paper 248. Bogor, Indonesia: CIFOR. https://doi. org/10.17528/cifor/007327
- [WARD] Woreda Agricultural and Rural Development. 2014. *Agriculture and Rural Development Annual Report*. Mekelle, Ethiopia: Woreda Agricultural and Rural Development (WARD).
- Widiarti, A., 2017. Pengusahaan Rebung Bambu Oleh Masyarakat, Studi Kasus Di Kabupaten Demak Dan Wonosobo. Jurnal Penelitian Hutan dan Konservasi Alam 10, 51–61. https://doi.org/10.20886/jphka.2013.10.1.51-61
- Widjaja EA. 1998. State of the art of Indonesian bamboo. In Rao AN and Rao VR, eds. Bamboo - Conservation, Diversity, Ecogeography, Germplasm, Resource Utilization and Taxonomy. Kunning and Xishuanbanna, Yunnan, China: International Board for Plant Genetic Resources (IPGRI); (now, Bioversity International).
- Wood SLR, Jones SK, Johnson JA, Brauman KA, Chaplin-Kramer R, Fremier A, Girvetz E, Gordon LJ, Kappel CV, Mandle L, Mulligan M, O'Farrell P, Smith WK, Willemen L, Zhang W and DeClerck FA. 2018. Distilling the role of ecosystem services in the Sustainable Development Goals. *Ecosystem Services* 29:70–82. https://doi.org/10.1016/j.ecoser.2017.10.010
- Xu L, Shi Y, Zhou G, Xu X, Liu E, Zhou Y, Zhang F, Li C, Fang H and Chen L. 2018. Structural development and carbon dynamics of Moso bamboo forests in Zhejiang Province, China. *Forest Ecology and Management* 409:479–88. https://doi.org/10.1016/j.foreco.2017.11.057

- Yeasmin L, Ali MN, Gantait S and Chakraborty S. 2015. Bamboo: an overview on its genetic diversity and characterization. *3 Biotech* 5:1–11. https://doi.org/10.1007/s13205-014-0201-5
- Yen TM and Lee JS. 2011. Comparing aboveground carbon sequestration between moso bamboo (*Phyllostachys heterocycla*) and China fir (*Cunninghamia lanceolata*) forests based on the allometric model. *Forest Ecology and Management* 261:995–1002. https://doi.org/10.1016/j. foreco.2010.12.015
- Yiping L, Yanxia L, Buckingham K, Henley G and Guomo Z. 2010. *Bamboo and Climate Change Mitigation: a comparative analysis of carbon sequestration*. Technical Report No. 32. Beijing, China: International Network for Bamboo and Rattan (INBAR).
- Yuen JQ, Fung T and Ziegler AD. 2017. Carbon stocks in bamboo ecosystems worldwide: Estimates and uncertainties. *Forest Ecology and Management* 393:113–38. https://doi.org/10.1016/j. foreco.2017.01.017
- Yusuf S, Syamani FA and Fatriasari W and Subyakto. 2018. Review on Bamboo Utilization as Biocomposites, Pulp and Bioenergy. *IOP Conference Series: Earth and Environmental Science* 141:012039. https://doi.org/10.1088/1755-1315/141/1/012039
- Zea Escamilla E and Habert G. 2014. Environmental impacts of bamboo-based construction materials representing global production diversity. *Journal of Cleaner Production* 69:117–27. https://doi.org/10.1016/j.jclepro.2014.01.067
- Zhang W, Ricketts TH, Kremen C, Carney K and Swinton SM. 2007. Ecosystem services and dis-services to agriculture. *Ecological Economics* 64:253–60. https://doi.org/10.1016/j. ecolecon.2007.02.024
- Zhou B-Z, Fu M-Y, Xie J-Z, Yang X-S and Li Z-C. 2005. Ecological functions of bamboo forest: Research and application. *Journal of Forestry Research* 16:143–47. https://doi.org/10.1007/ BF02857909

DOI: 10.17528/cifor/007433

CIFOR Working Papers contain preliminary or advance research results on tropical forest issues that need to be published in a timely manner to inform and promote discussion. This content has been internally reviewed but has not undergone external peer review.

Bamboo is well known for supporting people's livelihoods, and is widely used in landscape restoration programs while providing a wide range of ecosystem goods and services. However, while marketable goods from bamboo such as shoots for food and timber for construction, flooring and furniture are well known, the ecosystem services (ES) supply from bamboo is not, due to limited research. To date, very few studies highlight the role of bamboo forests in providing multiple ES that have local and global value. Lack of an appropriate framework and tools is considered a barrier to assessing the ES from bamboo forests. Therefore, this study attempts to develop an easy-to-apply framework to assess ES from bamboo and test them in three countries in Asia and Africa – Nepal, Indonesia and Ethiopia – in order to understand the relative supply capacity of the key ES from bamboo forests. The literature related to ES and assessment frameworks was reviewed so as to design an appropriate assessment framework for bamboo forests. This study offers an easy-to-apply framework that can be used widely. The research shows that the ES supply capacity of bamboo forests is higher than for industrial planted forest while it is lower than for the natural forests in all case study sites. The ES assessment from bamboo forests poses several challenges: defining and classifying ES, limited data, and complex relationships in trade-offs and synergies of ES that should be kept in mind while designing the framework.



RESEARCH PROGRAM ON Forests, Trees and Agroforestry The CGIAR Research Program on Forests, Trees and Agroforestry (FTA) is the world's largest research for development program to enhance the role of forests, trees and agroforestry in sustainable development and food security and to address climate change. CIFOR leads FTA in partnership with Bioversity International, CATIE, CIRAD, ICRAF, INBAR and TBI.

FTA's research is supported by CGIAR Fund Donors: cgiar.org/funders/

cifor.org | forestsnews.cifor.org



Center for International Forestry Research (CIFOR)

CIFOR advances human well-being, equity and environmental integrity by conducting innovative research, developing partners' capacity, and actively engaging in dialogue with all stakeholders to inform policies and practices that affect forests and people. CIFOR is a CGIAR Research Center, and leads the CGIAR Research Program on Forests, Trees and Agroforestry (FTA). Our headquarters are in Bogor, Indonesia, with offices in Nairobi, Kenya; Yaounde, Cameroon; Lima, Peru and Bonn, Germany.

