

CHAPTER 7

Suitability of bioenergy tree species on degraded peatlands in Central Kalimantan, Indonesia

Siti Maimunah, Syed Ajijur Rahman, Yusuf B Samsudin, Yustina Artati, Trifosa Iin Simamora, Sarah Andini, Soo Min Lee and Himlal Baral

Abstract: Vast areas of degraded peatlands in Kalimantan need a sustainable long-term restoration mechanism, ideally one that can address energy security without compromising food production or biodiversity conversation. This research assesses the survivability and growth performance of potential bioenergy crops: *gamal (Gliricidia sepium (Jacq.)* Walp.), *kaliandra (Calliandra calothyrsus Meissner), kemiri sunan (Reutealis trisperma (Blanco) Airy Shaw) and nyamplung (Calophyllum inophyllum L.), that could be cultivated to produce bioenergy and restore degraded peatlands. Parameters observed were tree height and stem diameter growth as well as plant survival rates. Trials was conducted on a two-hectare demonstration plot on burned degraded peatland in Buntoi Village, Pulang Pisau District, Central Kalimantan Province. Using a split plot design, two treatments were applied to each species, i.e., agroforestry (intercropped with <i>Ananas comosus (L.) Merr.)* and monoculture plantation. For each species, these treatments were replicated in two separate subplots. Results indicate *nyamplung* being the most adaptable species, followed by *kemiri sunan*, and both species performing better under agroforestry than monoculture treatments. Further study is needed to assess productivity and associated biofuel yields.

Keywords: bioenergy, agroforestry, peatland restoration Link: https://www.cifor.org/knowledge/publication/7033/ This is an edited version of an article previously published in *Land* (Maimunah et al. 2019).

7.1 Introduction

Due to population growth, urbanization and economic development, Indonesia's demand for bioenergy has increased significantly (IEA 2015), with depleting fossil fuel sources unable to meet increasing energy demands into the future (Firdaus et al. 2015). Whilst responding to interests in renewable energy and degraded land restoration, bioenergy can provide a potential alternative to meet growing energy demand. The Government of Indonesia has mandated to increase renewable energy production, including bioenergy, with the aim of renewables making up 23% of the national energy mix by 2025 (Gol 2014). However, expansion of bioenergy production could trigger competition with other land uses, such as food production and biodiversity conservation. To avoid such competition, degraded land has been identified as a potential target for bioenergy production (Nijsen et al. 2012). Central Kalimantan Province has a significant area of degraded land, estimated at approximately 7.2 million hectares (ha) (ICCC 2014). Forest conversion for other land uses, such as agriculture and open pit mining, is a key factor driving land degradation (Suwarno 2016). Frequent forest fire occurrence, particularly in recent years, has driven an escalation in degraded land, including degraded peatlands (Page et al. 2002). Fires have affected agricultural land managed by local farmers, causing productivity to fall, resulting in most burned land, including peatland, being abandoned due to its reduced fertility (Carlson et al. 2013).

Central Kalimantan is also facing energy deficits, with 42% of households in the province having no access to electricity (GGGI 2015). Consumption of biomass in traditional cooking practices is relatively high (IRENA 2017). To increase community access to energy, the central government, through the Ministry of Energy and Mineral Resources (ESDM), in collaboration with district and provincial governments, has initiated a bioenergy programme called Bioenergi Lestari. The programme involves planting bioenergy crops on approximately 62,500 ha of abandoned land, including degraded land in Pulang Pisau and Katingan districts, with the expectation of increasing bioenergy production (Rony 2015). However, very few studies provide useful information on bioenergy crops suitable for growing on degraded lands in Central Kalimantan. To fill this knowledge gap, this research project aimed to identify the most adaptable bioenergy crops suitable for degraded lands, and gauge their performance in agroforestry and monoculture systems.

As large areas, particularly peatlands, affected by deforestation and forest degradation need a viable long-term solution for restoration linked to energy security and producing renewable energy, the performance of bioenergy crops in restoring peatlands needed to be tested. This research aimed to assess the performance of potential bioenergy crops, and their potential for restoring burned and degraded peatlands without compromising food security.

7.2 Materials and methods

Buntoi Village, located between 02°48'59.4" S and 114°10'47.3" E in the district of Pulang Pisau in Central Kalimantan, Indonesia (Figure 1) was selected as the study site. Buntoi, with a total land area of 16,261.595 ha, is dominated by forest and agricultural land (Figure 2). Its soils are predominantly peat and alluvial. The village has a humid tropical climate with temperatures ranging from 26.5 to 27.5°C. The Ministry of Energy and Mineral Resources and the local government has chosen Buntoi Village as one of a number of locations under the Bioenergi Lestari project.

Buntoi has a total population of 2,729, most of whom depend on farming and rubber and *sengon* (*Albizia chinensis*) plantations (Buntoi Village Government 2017). In late 2015, Buntoi Village was badly affected by forest and peat fires, which destroyed large areas of farmers' productive land, including approximately 461 ha of rubber plantations. The burned land has since been abandoned, and farmers are now looking for alternative land uses to meet their livelihood needs.

Trials were conducted between March 2016 and February 2017 on two hectares of degraded peatland. Having a total of 16 subplots, a split plot design was applied to test the performance of four potential biofuel species under two different treatments: monoculture and agroforestry with a system involving intercropping with pineapple. The two-hectare total area of the plots limited the number of possible replications to only two.

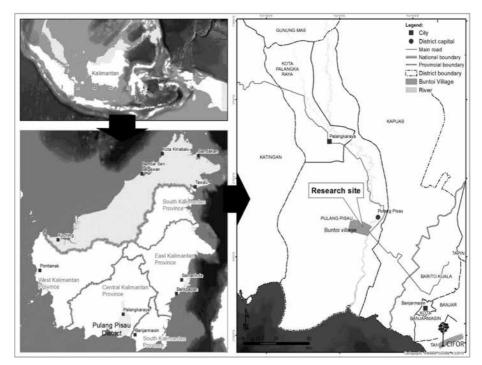


Figure 1. Location of Buntoi Village in Central Kalimantan Province, Indonesia

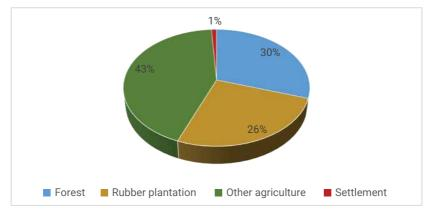


Figure 2. Land uses in Buntoi Village

Four species: Gamal (Gliricidia sepium), kaliandra (Calliandra calothyrsus), kemiri sunan (Reutealis trisperma) and nyamplung (Calophyllum inophyllum) were selected to test their capacity to adapt to extreme environmental conditions in degraded peatlands. Previous studies had suggested that nyamplung is adaptable to waterlogged areas (Leksono et al. 2014), kaliandra is tolerant to acidic soils of pH 4–5 (Palmer et al. 1995), kemiri sunan is adaptable to marginal land (Perry et al. 2013) and gamal is tolerant to acidic soils (Bhattacharya 2003) (Table 1.).

Parameters observed in our study included tree height (cm) and stem diameter (mm) measured from 10 cm above ground level. Survival rates were also observed by counting the total number of saplings surviving in each plot. Data were recorded on a monthly basis using the above parameters. As the research site was a fire-prone area, to ensure the safety of the trial plots we used a six-metre firebreak to separate the plots from natural vegetation and four-metre firebreaks to separate them from rubber trees and a road. We also used six-metre breaks between the different treatment plots. In terms of plant spacing, the different species were spaced as follows: *kaliandra* and *gamal* (2 m x 1 m), *kemiri sunan* and *nyamplung* (8 m x 8 m) and pineapple (*Ananas comosus*) (1 m x 1 m).

No.	Species	Type of biomass	Adaptation capability	References
1	Kaliandra	wood	Acidic soil (pH 4.9–5.3) and drought	Leksono et al. 2014; Vijay et al. 2016
2	Nyamplung	seed	Saline soil and waterlogged areas	Abram at al. 2017; Gaveau et al. 2016
3	Malapari (Pongamia pinnata)	seed	Saline soil and waterlogged areas	Arun et al. 2017; Mainoo and Ulzen-Appiah 1996
4	Kemiri sunan	seed	Areas with slope gradient of 15%-40%	Perry et al. 2013; Zi et al. 2012
5	Gamal	wood	Acidic soil (pH < 5.5)	Ong et al. 2011; Orwa et al. 2009

Table 1. Adaptability of selected bioenergy crops

Peatland depth profiles and pH values were also measured from four sample points in the trial plots by measuring their distance from a river, i.e., two samples taken 50 m from the river and two samples taken 200 m from the river. In addition to descriptive statistics, the results of non-parametric Kruskal-Wallis tests and post-hoc results of Wilcoxon rank-sum tests in R software (version 3.4.4) were used to analyse the data.

7.3 Results and discussion

Table 2. Peat depth profile and pH values in the trial plots

Peatland depth and pH values in the study plots ranged from 56 cm to 87 cm and from 2.88 to 3.19, respectively (Table 2). These showed that with a medium acidity level, peatland depth was relatively thicker in proximity to the river. The survival rates of energy crops shown in Figure 3 suggest that with survival rates of 88% and 48% respectively, *nyamplung* and *kemiri sunan* are adaptable to degraded peatlands. *Kaliandra* and *gamal*, however, were unable to survive in our trial plots. We may conclude, therefore, that only *nyamplung* and *kemiri sunan* are viable options for planting on burned degraded peatlands.

Sample no.	Distance from river (m)	pH value	Peat depth (cm)
1	50	2.88	85.00
2	50	2.95	87.00
3	200	2.81	77.00
4	200	3.19	56.00

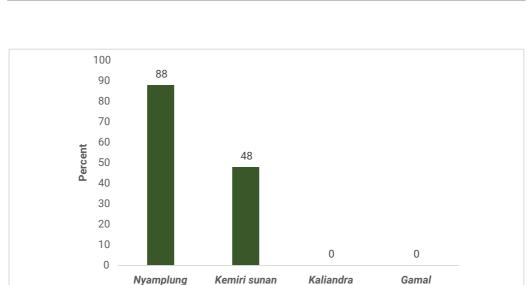


Figure 3. Survival rates of the four selected bioenergy species

Figures 4 and 5 show the growth rates in study plots for *nyamplung* and *kemiri sunan*; the two trialled species adaptable to degraded land. Growth rates for *nyamplung* were steady in all conditions except agroforestry plot B, where the growth rate was comparatively high for months five and six, after which it became steady. Growth rates for *kemiri sunan* remained steady under all conditions except monoculture plot B, where the growth rate for the first and last month was comparatively high. Higher growth rates for these months may have been due to external input and weather condition factors, i.e., fertilizer application and rainfall/sunlight, respectively. The figures also indicate that both species experienced better growth rates with intercropping than under monocultures. Nevertheless, further investigation is necessary to determine which external factors affect growth. Our data also illustrates stem diameter growth increasing steadily for both *nyamplung* and *kemiri sunan* under intercropping and monoculture systems (Figures 6 and 7).

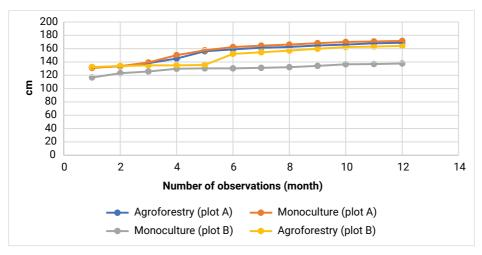


Figure 4. Tree height growth for nyamplung

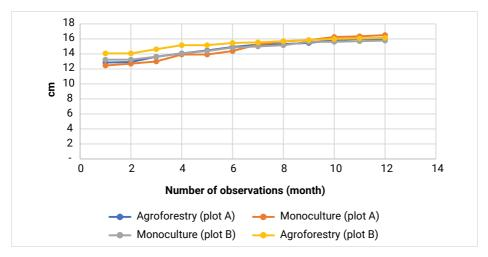


Figure 5. Tree height growth for kemiri sunan

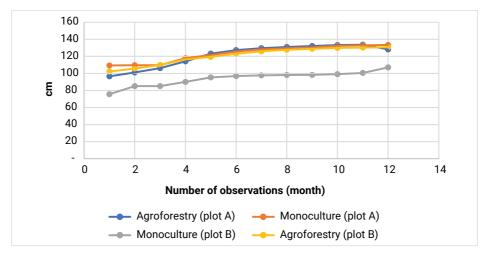


Figure 6. Stem diameter growth for nyamplung

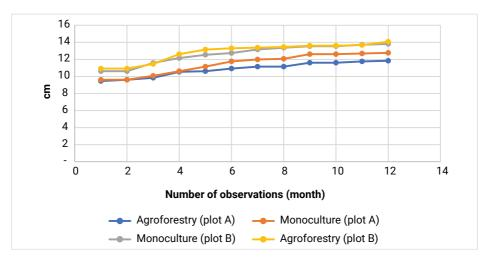


Figure 7. Stem diameter growth for kemiri sunan

Our Wilcoxon rank-sum tests further showed *nyamplung* performing better than *kemiri sunan* for both tree height and stem diameter growth (Figures 8 and 9). Both species performed better for tree height growth under agroforestry than monoculture treatments (Figure 10). However, only *nyamplung* performed well for stem diameter growth under agroforestry conditions (Figure 11).

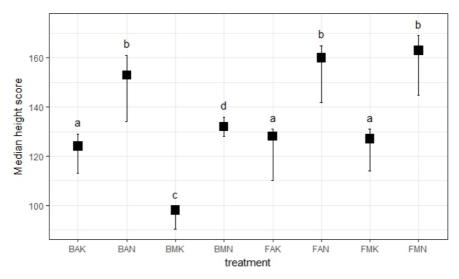


Figure 8. Results of Wilcoxon rank-sum tests on tree height for *nyamplung* and *kemiri sunan*

Notes: BAK = *kemiri sunan* agroforestry plot B; BAN = *nyamplung* agroforestry plot B; BMK = *kemiri sunan* monoculture plot B; BMN = *nyamplung* monoculture plot B; FAK = *kemiri sunan* agroforestry plot A; FAN = *nyamplung* agroforestry plot A; FMK = *kemiri sunan* monoculture plot A; and FMN = *nyamplung* monoculture plot A). Letters a, b, c and d show different tree height performance levels.

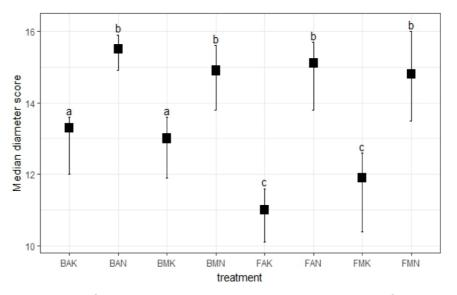


Figure 9. Results of Wilcoxon rank-sum tests on stem diameter for *nyamplung* and *kemiri sunan*

Notes: BAK = *kemiri sunan* agroforestry plot B; BAN = *nyamplung* agroforestry plot B; BMK = *kemiri sunan* monoculture plot B; BMN = *nyamplung* monoculture plot B; FAK = *kemiri sunan* agroforestry plot A; FAN = *nyamplung* agroforestry plot A; FMK = *kemiri sunan* monoculture plot A; and FMN = *nyamplung* monoculture plot A). Letters a, b and c show different stem diameter performance levels.

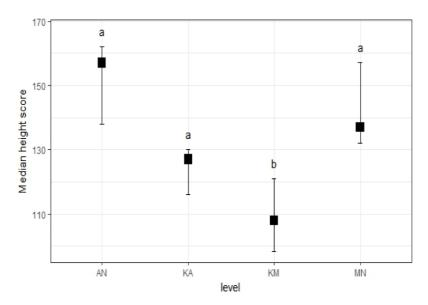


Figure 10. Results of Wilcoxon rank-sum tests on tree height under agroforestry and monoculture treatments for *nyamplung* and *kemiri sunan*

Notes: AN = nyamplung agroforestry; KA = kemiri sunan agroforestry; KM = kemiri sunan monoculture; and MN = nyamplung monoculture). Letters a and b show different tree height performance levels.

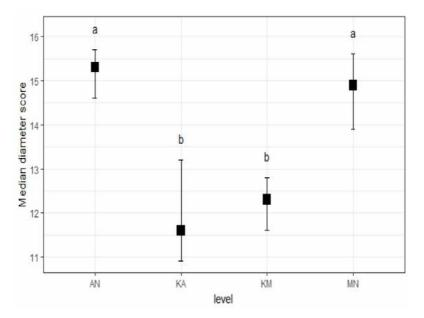


Figure 11. Results of Wilcoxon rank-sum tests on stem diameter under agroforestry and monoculture treatments for *nyamplung* and *kemiri sunan*

Notes: AN = nyamplung agroforestry; KA = kemiri sunan agroforestry; KM = kemiri sunan monoculture; and MN = nyamplung monoculture). Letters a and b show different stem diameter performance levels.

Our research shows *nyamplung* to be the species most adaptable to burned and degraded peatlands in Central Kalimantan, followed by *kemiri sunan*. Both species performed more favourably under agroforestry than monoculture treatments. This appears to be a win-win solution, as growing biofuel under agroforestry systems can be a better land-use strategy, considering the potential to enhance farm production and incomes, protect biodiversity and support sustainable development (Dagar et al. 2014). If the target is to motivate local farmers to use their degraded land for biofuel production, it is essential to consider that tree growing by farmers is often associated with multiple objectives influenced by livelihood necessities and local cultures (Rahman et al. 2008). Current literature emphasizes farmers' capacity to adopt tree planting being dependent on production technology, adequate physical infrastructure and developed markets for tree products (Shuren and Snelder 2008). Improved understanding of these circumstances is crucial for policy improvements to succeed in making tree planting feasible, acceptable and ultimately profitable for local people and related stakeholders (Franzel and Scherr 2002).

Planting millions of square kilometres of biofuel plantations could sequestrate huge amounts of carbon annually while also providing adequate energy stock (Mooney 2018). Supportive policies could further assist biofuel production on degraded land to avoid compromising agricultural production and to avert negative environmental consequences.

7.4 Conclusion

This study demonstrates that with survival rates of 88% and 48%, respectively, *nyamplung* and *kemiri sunan* were the most suitable of the four trialled bioenergy producing species for cultivation on degraded peatlands in Central Kalimantan. Neither *gamal* nor *kaliandra* appear to be viable options as none of the planted saplings survived. Growth performance indicators show that *nyamplung* grew better in agroforestry than monoculture treatment plots, in terms of both tree height and stem diameter. Similarly, *kemiri sunan* performed better in terms of tree height growth in agroforestry plots. This awareness of *nyamplung* and *kemiri sunan*'s capacity to survive on degraded peatlands and their improved performance under agroforestry systems can help promote the benefits of agroforestry and enhance farmers' livelihoods in addition to supporting sustainable development. Nevertheless, further studies are necessary on the production performance of both species to supplement the data.

Further studies are also needed to trial different species on different degraded peatlands. These should include more accurate extended measurement variables, such as soil nutrients, peat water table and peat depth. Selecting tree species with multiple benefits in terms of livelihoods, local culture familiarity and strong market value, may be beneficial for improving farmers' motivation to utilize degraded lands for biofuel production.

References

- Bhattacharya S, Salam PA, Pham H and Ravindranath N. 2003. *Biomass Bioenergy* 25: 471–482.
- Buntoi Village Government. 2017. Buntoi Village, Pulang Pisau District, Central Kalimantan Province, Indonesia. Indonesia: Government of Indonesia.
- Carlson KM, Curran LM, Asner GP, Pittman AM, Trigg SN and Adeney JM. 2013. *Nat Clim Change* 3: 283–287.
- Dagar JC, Singh AK and Arunachalam A. 2014. Introduction. *In* Agroforestry systems in India: Livelihood security and ecosystem services. Advances in Agroforestry Series. Dagar JC, Singh AK and Arunachalam A. eds. Netherlands: Springer. pp 1–19.
- Firdaus Y, Mukhtasor and Suroso A. 2011. *Jurnal Kelautan Nasional* 6: 1–12. Government of Indonesia Regulation No. 79/2014. Jakarta: Government of Indonesia.
- Franzel S and Scherr SJ. 2002. Introduction. *In* Franzel S and Scherr SJ. eds. *Trees on the farm: Assessing the adoption potential of agroforestry practices in Africa.* Wallingford, UK: CABI. pp. 1–11.
- GGGI (Global Green Growth Institute). 2015. Renewable energy options in Kalimantan: A green growth assessment. Accessed 27 March 2018. http://gggi.org/site/assets/ uploads/2017/12/GGGI%E2%80%99s-Technical-Guidelines-on-Green-Energy-Development_dereje-senshaw2017.pdf.
- ICCC (Indonesian Climate Change Centre). 2014. Crop to energy on degraded land as a step toward energy independence, carbon sink, agriculture and protection of REDD+ designated areas. Jakarta: ICCC.
- IEA (International Energy Agency). 2015. Indonesia 2015: Energy policies beyond IEA countries. France: IEA.
- IRENA (International Renewable Energy Agency). 2017. Renewable energy prospects: Indonesia, a REmap analysis. Abu Dhabi: IRENA.
- Leksono B, Windyarini E and Hasnah TM. 2014. *Nyamplung (Calophyllum inophyllum)* Cultivation for bioenergy and other utilization prospects. Jakarta: IPB Press.
- Mooney C. 2018. It's the big new idea for stopping climate change, but it has huge environmental problems of its own. Accessed 31 May 2018. https://www. washingtonpost.com/news/energy-environment/wp/2018/01/22/a-technology-manyhoped-would-fight-climate-change-would-cause-even-bigger-environmental-problemsscientists-say/?noredirect=on&utm_term=.0defcd729713
- Nijsen M, Edward S and Elke S. 2012. Detlef PV 2012. GCB Bioenergy 4: 130-147.
- Page SE, Siegert F, Rieley JO, van Boehm HD, Jaya A and Limin S. 2002. Nature 420: 61-65.
- Palmer B, Macqueen D and Gutteridge R. 1994. *Calliandra calothyrsus*: A multipurpose tree legume for humid locations. *In* Gutteridge R and Shelton M. eds. *Forage Tree Legumes in Tropical Agriculture*. Wallingford, UK: CAB Interactional. pp. 1–9.

- Rahman SA, de Groot W and Snelder DJ. 2008. Exploring the agroforestry adoption gap: Financial and socioeconomics of litchi-based agroforestry by smallholders in Rajshahi (Bangladesh). In Snelder DJ and Lasco RD. eds. Smallholder tree growing for rural development and environmental services: Lessons from Asia. Advances in Agroforestry Series. Netherlands: Springer 5, pp. 227–244.
- Rony. 2015. Kabupaten di Kalteng Jadi Percontohan Bioenergi. Accessed 27 March 2018. https://kalteng.antaranews.com/berita/245678/2-kabupaten-di-kalteng-jadipercontohan-bioenergi
- Schuren SHG and Snelder DJ. 2008. Tree growing on farms in Northeast Luzon (The Philippines): Smallholders' motivations and other determinants for adopting agroforestry systems. *In* Snelder DJ and Lasco RD. eds. *Smallholder tree growing for rural development and environmental services: Lessons from Asia. Advances in Agroforestry Series*. Netherlands: Springer 5, pp 75–97.
- Suwarno A. 2016. Optimising land use in Central Kalimantan Province, Indonesia: Modeling ecosystem benefits and land use dynamics. Netherlands: Wageningen University.